#### UNIVERSITY OF OKLAHOMA

#### GRADUATE COLLEGE

# STRUCTURE AND ASSEMBLY OF AVIAN COMMUNITIES ASSOCIATED WITH BLACK-TAILED PRAIRIE DOG ECOSYSTEMS

#### A DISSERTATION

#### SUBMITTED TO THE GRADUATE FACULTY

in partial fulfillment of the requirements for the

degree of

Doctor of Philosophy

By

GREGORY ALBERT SMITH Norman, Oklahoma 2007 UMI Number: 3261103

Copyright 2007 by Smith, Gregory Albert

All rights reserved.

# UMI®

#### UMI Microform 3261103

Copyright 2007 by ProQuest Information and Learning Company. All rights reserved. This microform edition is protected against unauthorized copying under Title 17, United States Code.

> ProQuest Information and Learning Company 300 North Zeeb Road P.O. Box 1346 Ann Arbor, MI 48106-1346

#### STRUCTURE AND ASSEMBLY OF AVIAN COMMUNITIES ASSOCIATED WITH BLACK-TAILED PRAIRIE DOG ECOSYSTEMS

# A DISSERTATION APPROVED FOR THE DEPARTMENT OF ZOOLOGY

BY

Mark V. Lomolino

William J. Matthews

Richard L. Cifelli

Michael E. Kaspari

Linda L. Wallace

© Copyright by GREGORY ALBERT SMITH 2007 All Rights Reserved.

#### Acknowledgments

I express sincere gratitude to my major professor, Mark Lomolino. I appreciate his encouragement, guidance, patience, and friendship throughout my project. I am indebted! I also greatly appreciate my co-Advisor, Bill Matthews. Thanks for sticking with me. I also thank my committee members, Mike Kaspari, Richard Cifelli, and Linda Wallace. I appreciate the time and effort they devoted to me and this project, and the end product was better because of their involvement.

I owe special thanks to the Department of Zoology for financial and logistical support while I conducted my research. I especially thank the Oklahoma Natural Heritage Inventory and Oklahoma Biological Survey with whom I was a member during my time at OU. Gary Schnell, Caryn Vaughan, Bruce Hoagland went out of their way to make sure students had the support they needed to conduct their research and this work would have been dramatically more difficult without that support.

I thank my lab/office-mates (Rob Channell, Tabbie Franklin, Katie Meier, and Dave Perault) who shared this experience with me and challenged me to think broad. It is much easier to face trying times when you know you are not alone. I greatly appreciate all of the wonderful field assistants we had during the project. This project lasted four years and involved long hours in the field in some inhospitable situations. I could not have had a better field crew. I also thank the many land owners and state and federal agencies that gave me access to their land.

Finally, I express my deepest appreciation to my wife, Melissa. I once joked that being married and starting a family delayed me finishing. Nothing could be further from the truth. You would not be reading this today if it were not for Melissa's support and constant reassurance that I could do it. I love you!! I also thank my parents, Milton and Dianne Smith, for their support (spiritually and financially) during my college years. I also thank my brothers, Jeff and Andy, and my daughter Olivia for their love and support. This was truly a team effort!

#### **Table of Contents**

ACKNOWLEDGMENTSiv
TABLE OF CONTENTSvi
LIST OF TABLESviii
LIST OF FIGURESx
ABSTRACTxvii
CHAPTERS:
1. Evolution and historical biogeography of prairie dog ecosystems
Abstract2
The North American Grassland Biome2
Prairie Dogs6
Evolution of Prairie Dogs7
Breeding Biology9
Habitat and Diet10
Ecosystem10
Current Status
Legal Status15
Biodiversity on the Great Plains19
Summary of Data Chapters21
Acknowledgments22
Literature Cited

2.	Avian communities associated with black-tailed prairie dog towns on the			
	shortgrass plains	.41		
	Abstract	.42		
	Introduction	.43		
	Materials and Methods	.46		
	Study Site	.46		
	Survey Methods	.47		
	Statistical Analyses	.49		
	Results	.51		
	Discussion	.56		
	Acknowledgments	.60		
	References	.60		
	Appendix 1	.85		
	Appendix 2	.91		
3.	Biogeography and landscape ecology of avian species on black-tailed prairie			
	dog (Cynomys ludovicianus) towns1	26		
	Abstract1	27		
	Introduction1	128		
	Methods1	131		
	Study Area1	131		
	Local Survey Methods1	31		
	GIS and Statistical Analyses1	33		

Results	\$5				
General Results	5				
Richness as a Function of Biogeographic Variables13	6				
Richness as a Function of Local and Landscape Level					
Variables13	6				
Geographic Gradients in Local Habitat, Land Cover, and Species					
Distributions13	37				
Discussion13	9				
Acknowledgments	1				
References14	2				

### List of Tables

Chapter 1					
Table 1. Comparison of five extant prairie dog species (modified from Hoogland					
1995)					
Table 2. History of the black-tailed prairie dog in the United States (modified from					
Barko 1997)					
Table 3. Synopsis of vertebrate species sightings on black-tailed prairie dog towns from					
the literature (Koford 1958; Tyler 1968; Campbell and Clark 1981; Agnew et al.					
1986; Reading et al. 1989)					
Table 4. Historic and current extent of prairie dog coverage in all states encompassing					
their range. Percent 1/4 historic begins calculations assuming only 25% of					
estimated historic acreage actually existed. Even if historic estimates of prairie					
dog abundance were off by 25%, dramatic declines are still evident (modified					
from Van Pelt 1999 and Luce 2002)					

#### Chapter 2

Table 1. North American grassland avifauna of the Great Plains (modified from Meng	el
1970 and Knopf 1996). Bold species have shown overall declining trends on	
Breeding Bird Survey routes from 1966-1993 (Knopf 1996) or 1966-1996	
(Peterjohn and Sauer 1999)	70

Table 2. Between-groups F-matrix based on discriminant function analysis for five

presence/absence data. Bold values are significant to at least the 0.05

#### Chapter 3

#### **List of Figures**

#### Chapter 1

Figure 1.	1. Geographic distribution of the five prairie dog species in North America			h America
(m	nodified from Hoogland 1995	)		

Figure 2. Until recent centuries, the geographic range of the black-tailed prairie dog remained remarkably stable throughout much of the Pleistocene and Holocene.
Symbols represent paleontologic records of the species, whereas the shaded area represents a reconstruction of the historic range at 200 years ago (modified from Graham 1986; see also Graham et al. 1996, Graham and Lundelius 1994).......40

#### Chapter 2

- Figure 2. Plot of discriminant function factor scores for habitat variables at A) 72 summer sites and B) 36 fall sites in the Oklahoma Panhandle during 1997, 1998, and 1999. Habitat differed significantly between five macrohabitat types (prairie dog towns, open range, scrub/sandsage, CRP grasses, and fallow crop field) in summer ( $F_{13,55} = 17.415$ , p < 0.001) and between four macrohabitat types (prairie

- Figure 6. Differences in assemblages of avian communities on 36 prairie dog towns and 36 paired sites in the Oklahoma Panhandle during summer and fall of 1997, 1998, and 1999, combined. Ordinations were based on correspondence analysis using presence/absence data and including only those species occurring on at least 5 sites. Summer paired sites are a combination of 4 paired habitat types (open rangeland, scrub/sandsage, fallow crop field, and CRP grasses). Fall paired sites do not include fallow crop fields. Species plot closest to macrohabitats in which they occurred most often. Macrohabitats plot closest to other macrohabitats with similar avian communities. Seasonal turnover in the regional species pool is reflected by the positioning of summer and fall sites on opposite sides of the plot. The location of each species or macrohabitat in ordination space corresponds to

Figure 7. Differences in assemblages of avian communities on 5 macrohabitats in the

Oklahoma Panhandle during summers of 1997, 1998, and 1999, combined.

 Chapter 3

Figure 1. Area of prairie dog towns surveyed as a function of easting. Town area decreases significantly from west to east ( $R_p$ =0.487, P=0.002).....154

- Figure 3. Species richness of birds during summer surveys as a function of cover of other black-tailed prairie dog towns (an inverse measure of isolation) within 10 km of the focal town. This relationship is not significant ( $R_s$ =-0.252, P=0.139)......156

- Figure 6. Species richness of birds during fall surveys as a function of cover of other black-tailed prairie dog towns (an inverse measure of isolation) within 10 km of the focal town. This relationship is not significant (R<sub>s</sub>=0.417, P=0.085)......159
- Figure 7. Species richness of birds during summer surveys as a function of a local environmental variable on prairie dog towns and a landscape variable around

prairie dog towns. Richness increases significantly with forb coverage on prairie dog towns (Rp=0.371, p=0.0263). Richness also increases significantly with area of scrub habitat within 10 km of the focal town ( $R_s$ =0.367, P=0.028)......160

#### Abstract

I examined avian communities on the shortgrass plains and tested for associations with black-tailed prairie dog (*Cynomys ludovicianus*) towns. The black-tailed prairie dog is one of five members of the genus *Cynomys* (Order Rodentia, Family Sciuridae) and is the only prairie dog species occurring in Oklahoma. Prairie dogs create and maintain a unique habitat by keeping vegetation clipped low to the ground and by construction of extensive, underground tunnel systems. Other species use dog towns as foraging sites, use burrows as dens or refugia from predators or severe weather, or use prairie dogs themselves as prey. Black-tailed prairie dogs have maintained a broad and relatively stable geographic range since the end of the Pleistocene and may have once covered from 40-100 million hectares. Today, they cover less than 5% of this area. The remaining towns are increasingly smaller, fragmented, and more isolated.

I tested the hypothesis that black-tailed prairie dogs influence avian community structure on the shortgrass prairie and essentially function as "islands" in a sea of grass. I surveyed 36 prairie dog towns and 36 paired sites without prairie dogs during summer and fall of 1997, 1998, and 1999 in the Oklahoma Panhandle. Surveys totaled 9,040 individual observations for 73 avian species. Significantly distinct avian communities were present on prairie dog towns when compared to sites within four different macrohabitats of the surrounding landscape: open rangeland, scrub/sandsage (*Artemisia filifolia*) habitats, Conservation Reserve Program (CRP) plots, and fallow crop fields. Relative densities of all bird species combined was higher on prairie dog towns versus paired sites in summer and fall. Mean species richness of birds was significantly higher on prairie dog towns than paired sites during summer, but there were no significant differences in fall. Assemblages of avian communities differed significantly between prairie dog towns and the four macrohabitat types during summer.

Burrowing owls (*Athene cunicularia*), killdeer (*Charadrius vociferous*), horned larks (*Eremophila alpestris*), and meadowlarks (*Sturnella* spp.) were positively and significantly associated with prairie dog towns during summer, while horned larks and ferruginous hawks (*Buteo regalis*) were significantly associated with prairie dog towns during fall. Richness was not significantly associated with town size or isolation. Richness was however associated with certain local habitat characteristics (percentage of forb coverage) and certain landscape-level variables (area of scrub habitat within 10 km of a focal town). Birds also show a strong geographic trend in richness, increasing significantly from west to east. These results are consistent with the emerging view that communities on relatively small islands are strongly influenced by characteristics of the surrounding landscape, variables other than area and isolation.

It is clear that even in their current remnant state, black-tailed prairie dogs continue to play a significant role in the assembly of ecological communities across the Great Plains. Conservation of prairie dogs goes well beyond a single species, and is an important strategy for the preservation of the prairie ecosystem as a whole.

## EVOLUTION AND HISTORICAL BIOGEOGRAPHY OF PRAIRIE DOG ECOSYSTEMS

Gregory A. Smith<sup>1,3</sup> and Mark V. Lomolino<sup>2</sup>

<sup>1</sup>Department of Zoology and Oklahoma Biological Survey, University of Oklahoma,

Norman, Oklahoma 73019 USA

<sup>2</sup>Department of Environmental and Forest Biology, State University of New York College

of Environmental Science and Forestry, Syracuse, New York 13210 USA

<sup>3</sup>Present address of GAS: Department of Biology, University of Akron, Akron, OH

44325-3908 USA

Running head: Historical biogeography of prairie dogs

Formatted for the *Journal of Mammalogy* 

Abstract. The purpose of this chapter is to place the current ecological role and status of black-tailed prairie dogs within the context of the evolutionary history of the Great Plains ecosystem. Black-tailed prairie dogs (Cynomys ludovicianus) have maintained a broad and relatively stable geographic range since the end of the Pleistocene. As such, numerous grassland species have adapted to the availability of this predictable resource. Dramatic declines in coverage of prairie dog towns since the early 1900's stimulated research into all aspects of prairie dog biology. Here we summarize the role of prairie dogs in grassland ecosystems, establishing the importance of this dominant herbivore of the Great Plains. In subsequent chapters, we report that prairie dog towns function as a distinct habitat type, strongly influencing avian distribution and abundance (Chapter 2) and that prairie dog towns can be viewed as "islands" in a sea of grass (Chapter 3). These findings have important insights for those attempting to understand and conserve biological diversity of these native, grassland communities. Key words: black-tailed prairie dogs; Cynomys ludovicianus; Great Plains; Oklahoma; Pleistocene.

#### THE NORTH AMERICAN GRASSLAND BIOME

Grasslands today are the largest of four major natural vegetation formations covering the earth's land surface (Sims and Risser 2000). They account for approximately 24% of the earth's vegetation and cover more than 4.6 billion ha. In the interior of North America, the Great Plains stretch more than 4000 km from Mexico to central Canada, and are over 640 km wide from the eastern edge of the Rocky Mountains to western Minnesota. Parts of ten states and three Canadian provinces lie within the boundaries of the Great Plains. Originally covering a nearly continuous expanse of almost 370 million ha in the United States, Canada, and Mexico combined, and extending eastward into Indiana, this area has been reduced to approximately 125 million ha since pre-settlement times (Sims and Risser 2000). Still, grasslands remain the largest natural biome in the United States. Grasslands appear in the fossil record almost 20 million years ago (mya), although the interior grasslands of North America did not begin their expansion until the Miocene-Pliocene transition 7-5 mya, and probably did not reach their pre-settlement extent until after the last glacial event 10,000 years ago (Axelrod 1985).

The advance of the Great Plains grasslands was made possible by four major conditions: (1) periods of increased aridity, which favored grasses and forbs at the expense of forested woodlands, (2) an increase in drought, especially west of the 100<sup>th</sup> meridian, which provided dry grass as a fuel source for fire, (3) an increase in the frequency of fire, both natural and manmade, and (4) grazing by large and small herbivores. Prior to the Pliocene Epoch, the middle Miocene (19-18 mya), was much cooler and moister than today. Fossil beds and palynological data from northwest Nebraska indicate the presence of ferns and monocots but also trees such as hawthorn (*Crataegus* spp.), locust (*Robinia* spp.), and elm (*Ulmus* spp.), which today occur in areas receiving as much as 900 mm of precipitation annually (Axelrod 1985). This area of Nebraska is dry, shortgrass plains today and receives only 400-430 mm of precipitation annually, including snow. By 14-13 mya, the climate of the northern Great Plains was beginning to dry, but was still considerably moister than today.

South Dakota border from this time period show evidence of predominantly deciduous forest, species such as maple (*Acer* spp.), hickory (*Carya* spp.), and hackberry (*Celtis* spp.) (MacGinitie 1962). The presence of large tortoises and crocodilians indicates a moist, subtropical climate, perhaps receiving as much as 760-890 mm of precipitation annually (Axelrod 1985). *Sabal* palms were also documented from northern New Mexico in this same time period (Axelrod and Bailey 1976). Grass pollen and fossils of grazing mammals are present, which would suggest the presence of grassy clearings within the woodland forest. Climates on the Great Plains were becoming warmer by the late Miocene, although still relatively moist. Tortoises, rhinos, peccaries, and an oreodont (an extinct North American pig-like artiodactyl) were present in fossil beds from Beaver County, Oklahoma 12-10 mya (Hesse 1936). The vegetation in the area was still predominantly floodplain forest, indicating precipitation levels much higher than today. The presence of herd animals, however, suggests at least some open savanna-like areas between the trees.

The onset of the Pliocene Epoch (7-5 mya) saw increasing aridity on the Great Plains. Evidence from fossil flora of Logan County, Kansas, suggests precipitation levels approximating what is found in that area today (Chaney and Elias 1936, Axelrod 1985). Fossils of grasses suggest a surge in speciation rates of during this period (Elias 1942). The much drier climates confined trees and forests to stream borders and valley bottoms allowing grasses to expand into areas previously unavailable to them during the dominance of forest (Axelrod 1985). Much of this drying was presumably due to the chilling of the oceans as the Antarctic ice sheet spread and, perhaps most importantly for the Great Plains, the uplift of the Rocky Mountains which intercepted moisture coming from the Pacific Ocean creating an ever-widening rain shadow as the mountains rose. In summary, the drying trends of the Miocene, and especially the Pliocene corresponded to a shift to increasingly more open ecosystems, with forests confined to valley and riparian sites with large patches of grassland in between (Axelrod 1985). Climates at this time were probably more seasonal than they are today (Hibbard 1970). Climate extremes began to increase during the Pleistocene with the onset of glaciations, but the presence of abundant mammalian browsers and grazers and reptiles continues to suggest a seasonally warm climate.

The cyclic advance and retreat of glaciers during the Pleistocene caused widespread changes globally and within the Great Plains region (see Lomolino et al. 2005). At least four major glacial advances, and the subsequent inter-glacial periods, within the past 600,000 years have shaped the present geographic distribution of the North American interior grasslands and the flora and fauna associated with it. In the early to mid-Pleistocene, oak (Quercus spp.) forest extended farther west onto the plains that it does today, while at least local stands of pine (*Pinus* spp.) and spruce (*Picea* spp.) were present in southwestern Kansas and the Oklahoma Panhandle. Spruce forest also extended into western Nebraska 12,000 years ago, while late Wisconsin boreal forest covered much of present day southern Minnesota, South Dakota, Nebraska, Kansas, and Missouri. The corresponding mammalian fauna, including numerous browsers and grazers, would indicate a mix of woodland and large open grassland patches. By the end of the Pleistocene, spruce forests were retreating north to be replaced by grassland

spreading from the southwest. The prairies of southern interior Canada are entirely postglacial (Axelrod 1985). By roughly 7,000 years ago, however, prairie ecosystems of the Great Plains extended farther north than they do today. By 3,000 years ago, the climate was cooling again and forests were moving south replacing grasslands.

#### PRAIRIE DOGS

The black-tailed prairie dog (*Cynomys ludovicianus*) is one of five members of the genus *Cynomys* (Order Rodentia, Family Sciuridae) found only in North America. The other members of the genus are the Mexican (*C. mexicanus*), Gunnisoni's (*C. gunnisoni*), white-tailed (*C. leucurus*), and Utah prairie dogs (*C. parvidens*). Differences in morphological, ecological, and behavioral characters as well as non-overlapping ranges allow the five species to be uniquely distinguished (Table 1). Black-tailed prairie dogs have the largest geographic range of any of the prairie dogs (Figure 1) and are believed to be most closely related to Mexican prairie dogs (Hoogland 1996). Black-tailed and Mexican prairie dogs are commonly placed in the subgenus *Cynomys* with Gunnison's, White-tailed, and Utah prairie dogs falling under the subgenus *Leucocrossuromys* (Hoogland 1996; Table 1).

Black-tailed prairie dogs were first identified from a skin obtained by Lewis and Clark on their 1804-1806 expedition (Smith 1967; Table 2). George Ord described the species and called it the Louisiana marmot to which he attributed the Latin name, *Arctomys ludovicianus*. In 1816, Rafinesque proposed the current generic name, *Cynomys*. Prairie dogs are large (400-1,500 g), diurnal, colonial, burrowing ground squirrels. Typical adults are brown or reddish-brown above and whitish below. The distal third of the tail of both sexes is characteristically black. Male pelage is usually redder than female pelage and adult males outweigh adult females by 10-15% (Hoogland 1996). Prairie dogs create large expanses of short surface vegetation, denuded external mounds, and underground tunnel systems. Such areas are called towns or colonies. Burrow entrances are typically 10-30 cm in diameter, 5-10 m long, and 2-3 m deep (Clark 1977). Within a colony, territorial harem-polygynous family groups called coteries are formed (King 1955). Coloniality increases predator detection as well as efficiently reducing tall vegetation. However, there are some costs associated with colonial living. Aggression tends to increase as colonies become denser (King 1955), individual members are more susceptible to contracting disease, and misdirected parental care may result. In fact, infanticide is one of the major causes of juvenile mortality in prairie dog colonies (Hoogland 1995).

#### Evolution of prairie dogs

The genus *Cynomys* has its first appearance in the fossil record in the late Pliocene, 2.5-1.8 mya (Goodwin 1990). The two subgenera, white-tailed prairie dogs (*C. Leucocrossuromys*) and black-tailed prairie dogs (*C. Cynomys*) are distinctly recognizable by the early Pleistocene, 1.8-0.75 mya (Goodwin 1993; see also Goodwin 1990). Today, white-tailed prairie dogs occupy shrub-steppe in high elevation, cold winter, relatively arid environments with short growing seasons. Black-tailed prairie dogs, on the other hand, inhabit prairie habitats of lower elevation, relatively mesic environments, with milder winters and longer growing seasons. These differences are likely due to thermal

tolerances and behavioral differences in the groups that dictate their distributions (Hoogland 1995; Table 1). There is no evidence that these behavioral and physiological characteristics are different today than in the past and therefore, we must assume that the distributions of these groups followed changes in climate and vegetation during the Pleistocene. In fact, the fossil record supports this. As mentioned above, during full glacial climate, the Great Plains exhibited a latitudinal gradient from cold and dry in the north to warm and moist in the south (Barry 1983). Sagebrush-steppe (Artemisia spp.) habitat was interspersed with spruce forest on the northern plains (Watts and Wright 1966) and probably extended south onto the central Great Plains (Fredlund and Jaumann 1987). The distribution of prairie dogs followed these vegetation changes. During the late Pleistocene glacials and interglacials, white-tailed prairie dogs (represented by the now extinct C. niobrarius) expanded north into the shrub-steppe habitats while blacktailed prairie dogs expanded southward and eastward (Goodwin 1990; Goodwin 1993). Black-tailed prairie dogs at one time extended south to the Gulf of Mexico and east into southeastern Texas and southwestern Iowa, well beyond their current range limits (Goodwin 1990). A southwesterly expansion is also supported by fossil evidence for black-tails (Goodwin 1990). Prairie dogs maintained this distribution throughout the "Ice Ages." There is, however, no indication that black-tailed prairie dogs attained their current northern distribution until the Holocene (Goodwin 1993). Although vegetation zones may have waxed and waned during the cyclic glaciations (Kapp 1965), apparently climatic changes were not enough to displace the white-tailed prairie dogs from their more northern distribution during that time (Goodwin 1993). This would indicate that

climatic changes since the last glaciation were more extreme than during the previous interglacials (Graham 19861; Graham and Mead 1987; King and Saunders 1986), paving the way for replacement of northern white-tailed populations by black-tailed prairie dogs during the Holocene. Throughout much of the Pleistocene, even during the interglacials, prairie dogs maintained a characteristic distribution of white-tails on the northen plains, black-tails in the south, and a zone of overlap on the central plains (Goodwin 1993). This zone of overlap may have shifted north or south with the climatic variations of the Pleistocene, but black-tailed prairie dogs are not found north of Nebraska until the Holocene (Goodwin 1990). Mexican prairie dogs (*C. mexicanus*) are probably a relictual species derived from *C. ludovicianus* during or since the late Pleistocene (McCullough and Chesser 1987).

#### Breeding Biology

Copulation occurs underground during winter or early spring. Young are born in April and first emerge from their natal burrows in May or June. Males disperse from the natal coterie sometime before sexual maturity, reducing chances for inbreeding (King 1955). Unlike many other rodent species, prairie dogs are not prolific breeders. Females do not reproduce until their second year. Laboratory studies have shown that females give birth to 1-8 young (average 3-5), but under natural conditions, Hoogland (1995) found the mean number of emergent juveniles per year for copulating females is  $1.61 \pm$ 1.74 (range 0-6) (Hoogland 1996). Hoogland (1995) found almost all demographic parameters to be highly variable from year to year and somewhat correlated to amount of precipitation the previous year. Larger litters followed wetter years. Further, over their lifetime, females produced an average of just  $4.25 \pm 3.85$  (range 0-18) emergent juveniles (Hoogland 1995). Coupled with fairly short life expectancies (mean of 2-3 years for males, 3-4 years for females in the wild), prairie dogs do not appear capable of recovering quickly from population crashes.

#### Habitat and Diet

Black-tailed prairie dogs inhabit short and mixed-grass prairies and desert grasslands up to an altitude of 1,700 m above sea level. There they consume numerous grasses and forbs (see Smith 1967 and Hoogland 1995 for exhaustive lists), but several species appear to be preferred. Buffalo grass (*Buchloe dactyloides*), prickly pear cactus (*Opuntia* spp.), and thistle (*Cirsium* spp.) are winter favorites while wheatgrass (*Agropyron* spp.), grama (*Bouteloua* spp.), buffalo grass, scarlet globemallow (*Sphaeralcea coccinea*), and rabbitbrush (*Chrysothamnus* spp.) are preferred in summer (Koford 1958, Summers and Linder 1978). Prairie dog grazing encourages an increase in plant species more tolerant to their grazing. Decreases in grass/forb ratios have been observed in prairie dog colonies providing opportunities for the establishment of more species and leading to greater plant diversity within towns than outside towns (Bonham and Lerwick 1976).

#### Ecosystem

Prairie dogs produce a homogeneous "lawn" of grasses and forbs within an individual town surrounded by significantly different habitats (Whicker and Detling 1988; Weltzin et al. 1997). Other species may use dog towns for forage, use burrows as dens, for protection from the elements, to escape from predators, or they use prairie dogs themselves as prey. A number of species depend on these prairie dog patches (Sharps and Uresk 1990) and this has led many ecologists to refer to them, we feel justifiably so, as ecosystem engineers and keystone species (Miller et al. 1994; Kotliar et al. 1999; Kotliar 2000; Miller et al. 2000). Ecosystem engineers are, "...organisms that directly or indirectly modulate the availability of resources (other than themselves) to other species, by causing physical state changes in biotic or abiotic materials. In so doing they modify, maintain, and/or create habitats" (Jones et al. 1994, pg. 376). Our studies indicate that even after being reduced to less than five percent of their historic range, prairie dog towns in western Oklahoma continue to be inhabited by distinct assemblages of vertebrate species and strongly influence community structure, creating a dynamic landscape across short and mixed grass prairie (see Chapters 2 and 3; Lomolino and Smith 2004).

Prairie dog towns are inhabited by a highly distinct assemblage of vertebrate species, including species of conservation priority. Terrestrial vertebrates strongly associated with prairie dog towns include American badgers (*Taxidea taxus*), thirteenlined ground squirrels (*Spermophilus tridecemlineatus*), domestic cattle (*Bos taurus*), cottontail rabbits (*Sylvilagus* spp.), coyotes (*Canis latrans*), northern grasshopper mice (*Onychomys leucogaster*), swift fox (*Vulpes velox*), pronghorn (*Antilocapra americana*), burrowing owls (*Athene cunicularia*), killdeer (*Charadrius vociferous*), horned larks (*Eremophila alpestris*), meadowlarks (*Sturnella* spp.), ferruginous hawks (*Buteo regalis*) and prairie rattlesnakes (*Crotalus viridis*) (Agnew et al. 1986; Barko et al. 1999; Lomolino and Smith 2004; Manzano-Fischer et al. 1999; Winter et al. 1999a; Kretzer and Cully 2001; Chapter 2). Before the turn of the century, this list of town associates likely would have included black-footed ferrets (*Mustela nigripes*), and perhaps bison (*Bison bison*), elk (*Cervus elaphus*), wolves (*Canis lupus*), and grizzly bears (*Ursus arctos*) (Benedict et al. 1996). Species of special concern that have been listed as town associates include the tiger salamander (*Ambystoma tigrinum*), prairie rattlesnake, ornate box turtle (*Terrapene ornata*), burrowing owl, mountain plover (*Charadrius montanus*), ferruginous hawk, swainson's hawk (*B. swainsoni*), prairie falcon (*Falco mexicanus*), golden eagle (*Aquila chrysaetos*), lesser prairie-chicken (*Tympanuchus pallidicinctus*), long-billed curlew (*Numenius americanus*), black-footed ferret, and swift fox (Tyler 1968; Butts 1976; Knowles et al. 1982; Agnew et al. 1986; Shackford and Tyler 1991; Allison et al. 1995; Desmond et al. 1995; Barko 1996).

Further, Reading et al. (1989) found 164 vertebrate species recorded from prairie dog towns across their entire range (Table 4). Although many of the species on this list are probably only causally dependent on prairie dog towns (e.g. Pied-billed Grebe [*Podilymbus podiceps*]), many others are closely associated with prairie dog towns which, until the previous century, constituted some of the most expansive and predictable resources and refugia for Great Plains species. Note also that most of the species listed as town associates are vertebrates, yet certain invertebrate species such as the black-widow spider (*Latrodectus mactans*) and the harvester ant (*Pogonomyrmex occidentalis*) are attracted to dog towns as well (Hoogland 1996). For other species, higher population densities are often reported on prairie dog towns versus neighboring sites. Agnew et al. (1986) found such a pattern in deer mice (*Peromyscus maniculatus*), grasshopper mice (*Onychomys leucogaster*), and horned larks (*Eremophila alpestris*). Thus, prairie dog

towns may be highly influential ecosystems across the Great Plains, providing resources for numerous species during some part of their life histories.

#### Current Status

Despite the broad and relatively stable range of the black-tailed prairie dog throughout much of the Pleistocene and Holocene (Figure 2), anthropogenic activities have reduced the coverage of this native grassland species and its associated community to approximately 2% of historic numbers (circa 1800). Black-tailed prairie dogs presently occur throughout most of their historic range, but their current distribution within that range is highly fragmented and their numbers have been drastically reduced. Prairie dog colonies are believed to have covered from 40-100 million hectares around the turn of the century, but only cover about 600,000 hectares today (Miller et al. 1994). Our recent surveys of towns in Oklahoma have also documented declines within the past 10-15 years (Lomolino and Smith 2001). In the Oklahoma Panhandle alone, areal coverage of prairie dog towns declined by about 45% between 1989 and 1997 (Lomolino and Smith 2001).

The anthropogenic decline in the geographic range of the black-tailed prairie dog, a species and ecosystem that dominated the Great Plains throughout much of the Pleistocene and early Holocene, has a geographic signature much like that of deforestation and other forms of fragmentation. Concurrent with the decimation of these native ecosystems, remnant patches (while perhaps increasing in number) became both smaller and more isolated. The likely effect of these biogeographic dynamics, whether fragmentation of old-growth forests (see Laurance and Bierregaard 1997; Lomolino and Perault 2000; Perault and Lomolino 2000) or prairie dog towns, is an overall decline in

persistence time for the entire metapopulation or metacommunity (see Hanski and Gilpin 1997). A relatively small number of populations, including those in some of the most isolated regions of the species' range, may persist through the 21st century. Given, however, the projected increased isolation of remnant towns, the likelihood of recolonization will be extremely remote. Just as important, because diversity is directly correlated with area for nearly all types of ecosystems (Rosenzweig 1995; Brown and Lomolino 1998), regional and global diversity of native grassland communities will experience substantial declines well before the last prairie dog town becomes extinct in the wild. Such declines in biological diversity are ongoing and evidenced by the documented declines of many town associates (e.g., burrowing owl [Speotyto cunicularia], ferruginous hawk [Buteo regalis], mountain plover [Charadrius montanus], and swift fox [Vulpes velox]), and the near extinction of black-footed ferrets (Mustela nigripes; Butts 1976; Knowles et al. 1982; Barko 1994; Miller et al. 1994; Desmond et al. 1995). For many of these species, town size may be just as important as town isolation or the total area of towns across the now highly fragmented range of this ecosystem engineer.

The relatively high persistence we observed for the most isolated populations is consistent with patterns in range collapse for endangered species, in general (Lomolino and Channell 1995 and 1998; Channell and Lomolino 2000a and b). It is not that these isolated populations are necessarily more resistant to anthropogenic extinction forces (e.g., land conversion or the spread of commensals and exotic species) or to the plague (an exotic, commensal disease; see Cully 2001), just that the most isolated populations are likely to be the last ones encountered by anthropogenic factors that tend to spread across native landscapes like a contagion. For an overwhelming majority of imperiled species of plants and animals studied, persistent populations are not necessarily the largest or those with highest population densities, but those most isolated from the point of initial contact (Lomolino and Channell 1995 and 1998; Channell and Lomolino 2000a and b). Therefore, areas along the periphery of the black-tailed prairie dog's historic range should not be abandoned as they may in the future provide valuable opportunities to maintain or reestablish populations of this important species. (Note that the last wild population of the black-footed ferret was discovered along the extreme periphery of its historic range.) Where anthropogenic extinction forces can be controlled (i.e., by minimizing poisoning, shooting and land conversion), population persistence of prairie dogs and associated species should be highest for the largest towns, while the likelihood of natural recruitment and recolonization should be highest for the less isolated ones.

#### Legal Status

On July 30, 1998 the National Wildlife Federation (NWF) petitioned the U.S. Fish and Wildlife Service (Service or USFWS) to emergency list the black-tailed prairie dog as threatened throughout its range. The NWF stated the emergency need was due to unregulated shooting and poisoning of prairie dogs that would occur during the Service's 12-month listing evaluation process. By law, the Service was compelled to respond to the petition within 90 calendar days. In September 1998, the Service responded to the NWF that although it did not believe the threshold had been met for emergency listing the black-tailed prairie dog, listing the species might be warranted and they would further evaluate the petition. On March 23, 1999 a positive 90-day finding for the petition was announced. This action initiated a 9-month review process for the petition. Starting in November 1998, state wildlife agencies and departments of agriculture in Wyoming, Montana, and South Dakota held a series of meetings with the Service and NWF to discuss the petition and the options the states have in regard to the petition. Based on discussions at these meetings, it was determined that involvement by all states, other management agencies, and tribal interest within the historic range of the black-tailed prairie dog was warranted and a meeting should be convened to begin developing an interstate effort to conserve the species.

On March 17, 1999 the Colorado Division of Wildlife (CDOW) invited various state, federal, tribal, and other entities with an interest in black-tailed prairie dogs to a meeting to assess the feasibility of a range wide conservation agreement. Meeting participants agreed that pursuing a conservation agreement was the most reasonable approach for black-tailed prairie dog conservation. They believed that if strong partnerships could be developed under this approach, it would be a significant step forward in bringing local governments, private landowners, and nongovernmental organizations directly into black-tailed prairie dog management. The purpose of the resultant Conservation Agreement is to manage, maintain, and enhance habitat and populations of black-tailed prairie dogs across its historic range and reduce the number of threats impacting their viability through the cooperation of private, tribal, federal, and state landowners. The Conservation Agreement has many elements that provide actions, opportunities, and incentives for interested parties to become involved with conservation.

The Conservation Agreement embraces two main components. The first is a Conservation Assessment, which describes the current status of the black-tailed prairie dog in the United States, Mexico, and Canada and identifies the threats limiting its conservation. The second component focuses on reducing or eliminating threats limiting black-tailed prairie dog viability, as defined in the Conservation Assessment. By implementing management actions such as eliminating mandatory control, regulating seasons or possession limits, maintaining and conserving their habitat and ecosystem needs, and establishing core populations on public lands to provide animals for dispersal to uninhabited areas, the cooperators of this conservation agreement contributed toward the conservation of the species. On February 4, 2004, the black-tailed prairie dog was removed from the US Fish and Wildlife Service "Candidate" species list (Table 2)

As mentioned previously and illustrated in Figure 1, the black-tailed prairie dog has the widest distribution of any prairie dog species. Formerly ranging from the Mississippi River in the east to the Rocky Mountains in the west and extending from Mexico to southern Canada, the black-tailed prairie dog occupied parts of eleven states (Arizona, Colorado, Kansas, Montana, Nebraska, New Mexico, North Dakota, Oklahoma, South Dakota, Texas, and Wyoming). Prairie dog colonies today are extirpated from Arizona with documented declines in Colorado (Fitzgerald et al. 1994), Kansas (Vanderhoof et al. 1994, Powell and Robel 1994), North Dakota (Bishop and Culbertson 1976), Oklahoma (Lomolino and Smith 2001), and Wyoming (Campbell and Clark 1981) (Table 3).

The drastic population decline of the black-tailed prairie in less than 100 years can

be linked to three major causes: (1) government subsidized eradication campaigns, (2) conversion of optimal habitat to agricultural fields, and (3) extinction of small populations from disease, particularly plague. Since the late 1880's, land owners (particularly ranchers and livestock owners) have been poisoning prairie dogs who they thought competed with their cattle for forage (Table 2). Early on, poisoning was haphazard and uncoordinated. But in 1902, C. Hart Merriam (1902), then Director of the Biological Survey (now the National Biological Service) gave credence to this belief when he estimated that prairie dogs reduced the productivity of grazing lands by 50-75% and authorized government subsidized funding of a prairie dog eradication program. Millions of prairie dogs were poisoned each year. Poisoning programs continue to this day (Roemer and Forrest 1996).

As population sizes decreased due to eradication and conversion of prime habitat to agricultural fields (including land that contained dog towns), prairie dogs became more susceptible to outbreaks of disease, particularly epizootics of sylvatic plague (*Yersinia pestis*) (Cully 1989) which often killed over 99% of individuals in the affected colony. Therefore, even though prairie dogs still occur throughout a significant portion of their historic range, current populations have become exceedingly fragmented and isolated, thus increasing their chances of extirpation by any number of causes, including plague.

Although the impetus for eradication programs was the fear that prairie dogs were competing with cattle for grazing land, several studies have since shown Merriam's estimate of prairie dog competition with cattle to be an exaggeration (O'Meilia et al. 1982; Collins et al. 1984; Miller et al. 1994). In fact, prairie dogs may improve forage quality within towns by keeping grasses in an early growing, more easily digestible stage, and several studies have documented the preference of cattle for grazing on prairie dog towns (Lomolino and Smith 2004). Further, it may not be economically feasible to control prairie dogs by poisoning when sound grazing practices may be more appropriate (Collins et al. 1984). Unfortunately, because eradication programs began around the turn of the century, before the science of ecology had begun to develop, early research concerning prairie dogs centered on effects of poisoning in an attempt to develop more efficient chemicals. Later, research focused on social behavior and coloniality of these large rodents (King 1955). The importance of prairie dogs as keystone species was not recognized until after most of the damage had been done and negative perceptions of prairie dogs had been ingrained in the minds of ranchers and land owners.

## BIODIVERSITY ON THE GREAT PLAINS

There are more vertebrate species on the Great Plains today than at any time in the post-settlement history of the region (Knopf and Samson 1997; Ostlie et al. 1997). Although this might seem promising at first, the influx of more generalist species has come at the expense of endemic grassland vertebrates which tend to be more specialized. This does present a conundrum for conservation biologists and land managers. The Oklahoma Panhandle has 20-40% of its potential natural vegetation remaining (Sieg et al. 1999). These changes in landuse have resulted in a decrease in native species coupled with a dramatic increase in non-endemic species (Samson and Knopf 1994; Sieg et al. 1999) such as forest edge birds, historically only present in midwestern oak and eastern

deciduous forests (Knopf 1986). Anthropogenic changes to the landscape have altered the interaction between drought, fire, and grazing such that habitat heterogeneity is decreasing. Such conditions favor generalists, not specialists. Historically, patchiness on the Great Plains was not static, but shifted dynamically in response to unpredictable droughts, irregular fire events, non-random grazing by nomadic large herbivores (Wallace et al. 1995), and correspondingly intense grazing by small herbivores (Vinton and Collins 1997). Black-tailed prairie dogs remain the only feature of this dynamic system still maintaining a broad, albeit sparse and highly fragmented, geographic distribution. Fire is now controlled and limited in its extent, and native large grazing guilds have been replaced by domestic cattle. When properly managed, cattle may be an adequate surrogate for bison (Hartnett et al. 1997), but prairie dogs are currently key to the maintenance of habitat heterogeneity on the plains.

Future conservation planning should take into consideration the need for a diversity of habitats, ranging from high disturbance areas such as prairie dog towns to low disturbance patches such as sandsage scrub. Specialist species and endemic species are often most susceptible to alterations of the landscape, such as fragmentation (Harris1984). Endemics should therefore be the focus of future conservation efforts on the Great Plains (Knopf and Samson 1995; Mulhern and Knowles 1998). To the extent that it is possible, restoration of the processes that shaped the plains should also be a focus of conservation efforts. Recovery of prairie dogs provides the beginning of a solution for both of these tasks. Taken together, it is clear that even in their current remnant state, black-tailed prairie dogs continue to play a significant role in the assembly

of ecological communities across the Great Plains. Conservation of prairie dogs goes well beyond a single species, but is in fact an important strategy for the preservation of the prairie ecosystem as a whole.

## SUMMARY OF DATA CHAPTERS

Prairie dog towns are distinct features of the Great Plains landscape. Chapter 2 tests the hypothesis that black-tailed prairie dogs influence avian community structure on the shortgrass plains. Bird counts on prairie dog towns paired with non-prairie dog matrix habitats showed that assemblages of avian communities differed significantly between these habitat types. Several species were positively and significantly associated with prairie dog towns, evidence that even in their remnant state, prairie dogs remain an important component of the Great Plains landscape.

Chapter 2 provides evidence that prairie dog towns are an important part of the overall landscape but how do birds respond to characteristics of individual towns? In Chapter 3 we tested patterns of species richness and species composition, treating prairie dog towns as islands in a "sea" of grass. Results suggest that avian communities on prairie dog towns may be more strongly influenced by local and landscape-level habitat characteristics than by island characteristics such as area and isolation of dog towns. These results are indicative of "small island effects." This suggests some important conservation considerations. Namely that preservation of prairie dog towns is not enough. Prairie dog conservation must be approached as part of an ecosystem, not as islands unto their own.

21

#### ACKNOWLEDGMENTS

This research was funded by a National Science Foundation (NSF) grant (DEB-9622137), 2 Research Experience for Undergraduates (REU) supplements from NSF (DEB-9820439, and DEB-9942014), and 2 faculty enrichment grants from the College of Arts and Sciences of the University of Oklahoma to M. V. Lomolino, and a George Miksch Sutton Scholarship in Ornithology and grants from the Department of Zoology and Graduate Student Senate of the University of Oklahoma to G. A. Smith.

#### LITERATURE CITED

- Agnew, W., D. W. Uresk, and R. M. Hansen. 1986. Flora and fauna associated with prairie dog colonies and adjacent ungrazed mixed-grass prairie in western South Dakota. Journal of Range Management 39:135-139.
- Allison, P. S., A. W. Leary, and M. J. Bechard. 1995. Observations of wintering Ferruginous Hawks (*Buteo regalis*) feeding on prairie dogs (*Cynomys ludovicianus*) in the Texas Panhandle. Texas Journal of Science 47:235-237.
- Axelrod, D. I. 1985. Rise of the grassland biome, central North America. Botanical Review 51:163-201.
- Axelrod, D. I., and H. P. Bailey. 1976. Tertiary vegetation, climate, and altitude o**Rib**e Grande depression, New Mexico-Colorado. Paleobiology 2:235-254.
- Barko, V. A. 1996. Effect of the black-tailed prairie dog on avifaunal composition in southern shortgrass prairie. M.S. Thesis, Oklahoma State University, Stillwater, OK.

- Barko, V. A. 1997. History of policies concerning the black-tailed prairie dog: a review. Proceedings of the Oklahoma Academy of Science 77:27-33.
- Barko, V. A., J. H. Shaw, and D. M. Leslie, Jr. 1999. Birds associated with black-tailed prairie dog colonies in southern shortgrass prairie. Southwestern Naturalist 44:484-489.
- Barry, R. G. 1983. Late-Pleistocene climatology. Pages 390-407 *in* Late-Quaternary environments of the United States (H. E. Wright, Jr., editor), Vol. 1: The late Pleistocene (S. C. Porter, editor). University of Minnesota Press, Minneapolis, MN.
- Benedict, R. A., P. W. Freeman, and H. H. Genoways. 1996. Prairie legacies –
  Mammals. Pages 149-166 in F. B. Samson and F. L. Knopf, editors. Prairie conservation. Island Press, Washington, D.C.
- Bishop, N. G., and J. L. Culbertson. 1976. Decline of prairie dog towns in southwestern North Dakota. Journal of Range Management 29:217-220.
- Bonham, C. D., and A. Lerwick. 1976. Vegetation changes induced by prairie dogs on shortgrass prairie. Journal of Range Management 29:221-225.
- Brown, J. H., and M. V. Lomolino. 1998. Biogeography, 2<sup>nd</sup> edition. Sinauer Associates, Inc. Publishers, Sunderland, MA.
- Butts, K. O. 1976. Burrowing Owls wintering in the Oklahoma Panhandle. Auk. Campbell, T. M., III, and T. W. Clark. 1981. Colony characteristics and vertebrate associates of white-tailed and black-tailed prairie dogs in Wyoming. American Midland Naturalist 105:269-276.

- Chaney, R. W., and M. K. Elias. 1936. Late Tertiary floras from the High Plains. Publications of the Carnegie Institution of Washington 476:1-72.
- Channell, R. and M. V. Lomolino. 2000a. Dynamic biogeography and conservation of endangered species. Nature 403:84-86.
- Channell, R. and M. V. Lomolino. 2000b. Trajectories to extinction: spatial dynamics of the contraction of geographical ranges. Journal of Biogeography 27:169-179.
- Clark, T. W. 1977. Ecology and ethology of the white-tailed prairie dog (*Cynomys leucurus*). Publications in Biology and Geology, Milwaukee Public Museum, Milwaukee, WI, 3:1-97.
- Collins, A. R., J. P. Workman, and D. W. Uresk. 1984. An economic analysis of blacktailed prairie dog (*Cynomys ludovicianus*) control. Journal of Range Management 37:358-361.
- Cully, J. F., Jr. 1989. Plague and prairie dog ecosystems: importance for black-footed ferret management. Pages 47-55 *in* The prairie dog ecosystem: managing for biological diversity. Montana BLM Wildlife Technical Bulletin No. 2 (T. W. Clark, Dan Hinckley, and T. Rich, eds.). Bureau of Land Management, Billings, MT.
- Cully, J. F., Jr. 2001. Interspecific comparisons of sylvatic plague in prairie dog. Journal of Mammalogy 82:894-905.
- Desmond, M. J., J. A. Savidge, and T. F. Seibert. 1995. Spatial patterns of Burrowing Owl (Speotyto cunicularia) nests within black-tailed prairie dog (Cynomys ludovicianus) towns. Canadian Journal of Zoology 73:1375-1379.

- Elias, M. K. 1942. Tertiary prairie grasses and other herbs from the High Plains. Special Paper of the Geological Society of America 41:1-176.
- Fitzgerald, J. P., C. A. Meaney, and D. M. Armstrong. 1994. Mammals of Colorado. Denver Museum of Natural History and University Press of Colorado, Niwot, CO.
- Fredlund, G. G., and P. J. Jaumann. 1987. Late Quaternary palynological and paleobotanical records from the central Great Plains. Pages 167-178 *in*Quaternary environments of Kansas (W. C. Johnson, editor). Kansas Geological Survey, Guidebook Series 5, Lawrence, KS.
- Goodwin, H. T. 1990. Systematics, biogeography, and evolution of fossil prairie dogs (Genus *Cynomus*). Ph.D. Dissertation, University of Kansas, Lawrence, KS.
- Goodwin, H. T. 1993. Subgeneric identification and biostratigraphic utility of latePleistocene prairie dogs (*Cynomys*, Sciuridae) from the Great Plains.Southwestern Naturalist 38:105-110.
- Graham, R. W. 1986. Plant-animal interactions and Pleistocene extinctions. Pages 131-154 in Dynamics of extinction (D. K. Elliot, editor). John Wiley & Sons, New York, NY.
- Graham, R. W., and J. I. Mead. 1987. Environmental fluctuations and evolution of mammalian faunas during the last deglaciation in North America. Pages 371-402 *in* The geology of North America, Vol. K-1: North America and adjacent oceans during the last deglaciation (W. F. Ruddiman and H. E. Wright, Jr., editors). Geological Society of North America, Boulder, CO.

- Hanski, I. A., and M. E. Gilpin (eds.). 1997. Metapopulation biology: ecology, genetics, and evolution. Academic Press, New York, NY.
- Harris, L. D. 1984. The fragmented forest: island biogeography theory and the preservation of biotic diversity. University of Chicago Press, Chicago, IL.
- Hartnett, D. C., A. A. Steuter, and K. R. Hickman. 1997. Comparative ecology of native and introduced ungulates. Pages 72-101 in F. L. Knopf and F. B. Samson, editors. Ecology and conservation of Great Plains vertebrates. Springer, New York.
- Hesse, C. J. 1936. Lower Pliocene vertebrate fossils from the Ogallala Formation (Laverne Zone) of Beaver County, Oklahoma. Publications of the Carnegie Institution of Washington 467:47-72.
- Hibbard, C. W. 1970. Pleistocene mammalian local faunas from the Great Plains and central lowland provinces of the United States. Page 395-433 *in* Pleistocene and Recent environments of the Central Great Plains (W. Dort, Jr. and J. K. Jones, Jr., editors). University Press of Kansas, Lawrence, KS.
- Hoogland, J. L. 1995. The black-tailed prairie dog: social life of a burrowing mammal. University of Chicago Press, Chicago, IL.
- Hoogland, J. L. 1996. *Cynomys ludovicianus*. Mammalian Species (No. 535). American Society of Mammalogists, Lawrence, KS.
- Jones, C. G., J. H. Lawton, and M. Shachak. 1994. Organisms as ecosystem engineers. Oikos 69:373-386.

- Kapp, R. O. 1965. Illinoian and Sangamon vegetation in southwestern Kansas and adjacent Oklahoma. Contributions from the Museum of Paleontology, University of Michigan 19:167-255.
- King, J. A. 1955. Social behavior, social organization, and population dynamics in a black-tailed prairie dog town in the Black Hills of South Dakota. Contributions from the Laboratory of Vertebrate Biology, University of Michigan, 67:1-123.
- King, J. E., and J. J. Saunders. 1986. *Geochelone* in Illinois and the Illinoian-Sangamonian vegetation of the type region. Quaternary Research 25:89-99.
- Knopf, F. L. 1986. Changing landscapes and the cosmopolitanism of eastern Colorado avifauna. Wildlife Society Bulletin 14:132-142.
- Knopf, F. L., and F. B. Samson. 1997. Conservation of grassland vertebrates. Pages 273-289 *in* Ecology and conservation of Great Plains vertebrates (F. L. Knopf and F. B. Samson, editors). Springer, New York, NY.
- Knowles, C. J., C. J. Stoner, and S. P. Gieb. 1982. Selective use of black-tailed prairie dog towns by Mountain Plovers. Condor 84:71-74.
- Koford, C. B. 1958. Prairie dogs, whitefaces, and blue grama. Wildlife 3:1-78.
- Kotliar, N. B., B. W. Baker, A. D. Whicker, and G. Plumb. 1999. A critical review of assumptions about the prairie dog as a keystone species. Environmental Management 24:177-192.
- Kotliar, N. B. 2000. Application of the new keystone-species concept to prairie dogs: how well does it work? Conservation Biology 14:1715-1721.

- Kretzer, J. E., and J. F. Cully, Jr. 2001. Effects of black-tailed prairie dogs on reptiles and amphibians in Kansas shortgrass prairie. Southwestern Naturalist 46:171-177.
- Laurence, W. F., and R. O. Bierregaard, Jr. (eds.). 1997. Tropical forst remnants: ecology, management, and conservation of fragmented communities. University of Chicago Press, Chicago, IL.
- Lomolino, M. V., B. R. Riddle, and J. H. Brown. 2005. Biogeography. 3rd ed. Sinauer Associates, Inc. Publishers, Sunderland, MA.
- Lomolino, M. V. and R. Channell. 1995. Splendid isolation: patterns of range collapse in endangered mammals. Journal of Mammalogy 76:335-347.
- Lomolino, M. V. and R. Channell. 1998. Range collapse, reintroductions, and biogeographic guidelines for conservation: a cautionary note. Conservation Biology 12:481-484.
- Lomolino, M. V., and D. R. Perault. 2000. Assembly and disassembly of mammal communities in a fragmented temperate rain forest. Ecology 81:1517-1532.
- Lomolino, M. V., and G. A. Smith. 2001. Dynamic biogeography of prairie dog (*Cynomys ludovicianus*) towns near the edge of their range. Journal of Mammalogy 82:937-945.
- Lomolino, M. V. and G. A. Smith. 2004. Terrestrial vertebrate communities at blacktailed prairie dog (*Cynomys ludovicianus*) towns. Biological Conservation 115:89-100.

- Luce, R. J. 2001. A multi-state conservation plan for the black-tailed prairie dog,Cynomys ludovicianus, in the United States -- an addendum to the Black-tailedPrairie Dog Conservation Assessment and Strategy, November 3, 1999.
- MacGinitie, H. D. 1962. The Kilgore flora: a late Miocene flora from northern Nebraska. University of California Publications in Geological Science 35:67-158.
- Manzano-Fischer, P., R. List, and G. Ceballos. 1999. Grassland birds in prairie-dog towns in northwestern Chihuahua, Mexico. Studies in Avian Biology 19:263-271.
- McCullough, D. A., and R. K. Chesser. 1987. Genetic variation among populations of the Mexican prairie dog. Journal of Mammalogy 68:555-560.
- Merriam, C. H. 1902. The prairie dog of the great plains. Pages 257-270 in Yearbook of United States Department of Agriculture (1901). U.S. Government Printing Office, Washington, D.C.
- Miller, B., G. Ceballos, and R. Reading. 1994. The prairie dog and biotic diversity. Conservation Biology 8:677-681.
- Miller, B., R. Reading, J. Hoogland, T. Clark, G. Ceballos, R. List, S. Forrest, L.Hanebury, P. Manzano, J. Pacheco, and D. Uresk. 2000. The role of prairie dogs as keystone species: response to Stapp. Conservation Biology 14:318-321.
- Mulhern, D. W., and C. J. Knowles. 1998. Black-tailed prairie dog status and future conservation planning. Pages 19-29 *in* Conserving biodiversity on native rangelands: symposium proceedings; August 17, 1995; Fort Robinson State Park, Nebraska (D. Uresk, G. L. Schenbeck, and J. T. O'Rourke, editors). General

Technical Report RM-GTR-298. USDA Forest Service, Rocky Mountain Forest and Range Experiment Station, Fort Collins, CO.

- O'Meilia, M. E., F. L. Knopf, and J. C. Lewis. 1982. Some consequences of competition between prairie dogs and beef cattle. Journal of Range Management 35:580-585.
- Ostlie, W. R., R. E. Schneider, J. M. Aldrich, T. M. Faust, R. L. B. McKim, and S. J. Chaplin. 1997. The status of biodiversity in the Great Plains. The Nature Conservancy, Arlington, VA.
- Perault, D. R., and M. V. Lomolino. 2000. Corridors and mammal community structure across a fragmented, old-growth forest landscape. Ecological Monographs 70:401-422.
- Powell, K. L., and R. J. Robel. 1994. Size and location of black-tailed prairie dog towns in Meade and Gray Counties, Kansas. Transactions of the Kansas Academy of Science 97:44-49.
- Reading, R. P., S. R. Beissinger, J. J. Grensten, and T. W. Clark. 1989. Attributes of black-tailed prairie dog colonies in northcentral Montana, with management recommendations for the conservation of biodiversity. Pages 13-27 *in* The prairie dog ecosystem: managing for biological diversity. Montana BLM Wildlife Technical Bulletin No. 2 (T. W. Clark, Dan Hinckley, and T. Rich, eds.). Bureau of Land Management, Billings, MT.
- Roemer, D. M., and S. C. Forrest. 1996. Prairie dog poisoning in northen Great Plains: an analysis of programs and policies. Environmental Management 20:349-359.

- Rosenzweig, M. L. 1995. Species diversity in space and time. Cambridge University Press, Cambridge, United Kingdom.
- Samson, F. B., and F. L. Knopf. 1994. Prairie conservation in North America. BioScience 44:418-421.
- Shackford, J. S., and J. D. Tyler. 1991. Vertebrates associated with black-tailed prairie dog colonies in Oklahoma. Report submitted to the Oklahoma Department of Wildlife Conservation, Oklahoma City, Oklahoma.
- Sharps, J. C., and D. W. Uresk. 1990. Ecological review of black-tailed prairie dogs and associated species in western South Dakota. Great Basin Naturalist 50:339-345.
- Sieg, C. H., C. H. Flather, and S. McCanny. 1999. Recent biodiversity patterns in the Great Plains: implications for restoration and management. Great Plains Research 9:277-313.
- Sims, P. L., and P. G. Risser. 2000. Grasslands. Pages 324-356 in North American terrestrial vegetation, 2<sup>nd</sup> edition (M. G. Barbour and W. D. Billings, editors). Cambridge University Press, Cambridge, UK.
- Smith, R. E. 1967. Natural history of the prairie dog in Kansas. Miscellaneous Publication No. 49 of the University of Kansas Museum of Natural History and State Biological Survey of Kansas.
- Summers, C. A., and R. L. Linder. 1978. Food habits of the black-tailed prairie dog in western South Dakota. Journal of Range Management 31:134-134-136.
- Tyler, J.D. 1968. Distribution and vertebrate associates of the black-tailed prairie dog in Oklahoma. Ph.D. Dissertation, University of Oklahoma, Norman, OK.

- Vanderhoof, J. L., R. J. Robel, and K. E. Kemp. 1994. Numbers and extent of blacktailed prairie dog towns in Kansas. Transactions of the Kansas Academy of Science 97:36-43.
- Van Pelt, W. E. 1999. The black-tailed prairie dog conservation assessement and strategy. Nongame and Endangered Wildlife Program Technical Report 159. Arizona Game and Fish Department, Phoenix, AZ.
- Vinton, M. A., and S. L. Collins. 1997. Landscape gradients and habitat structure in native grasslands of the central Great Plains. Pages 3-19 *in* Ecology and conservation of Great Plains vertebrates (F. L. Knopf and F. B. Samson, editors). Springer, New York, NY.
- Wallace, L. L., M. G. Turner, W. H. Romme, R. V. O'Neill, and Y. Wu. 1995. Scale of heterogeneity of forage production and winter foraging by elk and bison. Landscape Ecology 10:75-83.
- Watts, W. A., and H. E. Wright, Jr. 1966. Late-Wisconsin pollen and seed analysis from the Nebraska sandhills. Ecology 47:202-210.
- Whicker, A. D., and J. K. Detling. 1988. Ecological consequences of prairie dog disturbances. Bioscience 38:778-785.
- Winter, S. L., J. F. Cully, Jr., and J. S. Pontius. 1999a. Influence of prairie dog colonies and climatic variation on bird communities in Kansas shortgrass prairie. Page 374 in J. Thorpe, T. A. Steeves, and M. Gollop, editors. Proceedings of the fifth prairie conservation and endangered species conference. Provincial Museum of Alberta, Edmonton, Alberta, Canada.

Winter, S. L., J. F. Cully, Jr., and J. S. Pontius. 1999b. Influence of prairie dogs on vegetation in Kansas shortgrass prairie. Pages 375-379 in J. Thorpe, T. A. Steeves, and M. Gollop, editors. Proceedings of the fifth prairie conservation and endangered species conference. Provincial Museum of Alberta, Edmonton, Alberta, Canada.

	Cynomys Cynomys spp.		Cynomys Leucocrossuromys spp.		
	Black-tailed	Mexican	Gunnison's	White-tailed	Utah
Length of tail (mm)	60-100	90-110	30-65	30-65	30-65
Number of teats	8	8	10	10	10
Black-tipped tail	Yes	Yes	No	No	No
Black spot above eye	No	No	No	Yes	Yes
Typical colony size	> 1,000	?	< 500	< 500	< 500
# different calls/sounds	12	?	9	7	7?
Hibernation	No	No	Yes	Yes	Yes
2n number	50	50	40	50	50
Gestation (days)	34 or 35	?	29 or 30	?	?
Lactation (days)	37-51	41-50?	35-44	?	?
Age of first copulation	2	1?	1	1	1
Status	Rare	Endangered	Rare	Rare	Threat ened

Table 1. Comparison of five extant prairie dog species (modified from Hoogland 1995).

Table 2. History of the black-tailed prairie dog in the United States (modified from Barko 1997).

Date	Event
1802-1804	Described and collected by Lewis and Clark.
1815	Taxonomic description by Ord.
late 1880's	Haphazard poisoning, no concerted effort
1902	C.H. Merriam calls for prairie dog eradication
1902 - 1915	Poisoning program controlled by livestock industry
1915	Federally funded poisoning programs began
1920's	Millions of prairie dogs were poisoned each year
1929	Predatory Animal and Rodent Control Division created (Animal Damage Control)
1931	Animal Damage Control Act passed
1939	Fish and Wildlife Service created and Division of Predatory Animal and Rodent Control transferred to its Bureau of Sport Fisheries and Wildlife - responsible for eradicating prairie dogs and protecting species depending on prairie dogs
1971	Nixon bans toxicants causing secondary poisoning - zinc phosphide developed with "prairie dog use only" label
1981	Reagan reverses Nixon's ban, increases ADC programs. Transfers ADC to Department of Agriculture relieving USFWS of contradictory tasks
1990's	Poisoning continues on federal, state, and private lands
July 31, 1998	Petitioned for listing as a Threatened Species by the National Wildlife Federation and Biodiversity Legal Foundation
March 15, 1999	Positive 90-day finding from the US Fish and Wildlife Service.
February 4, 2004	Warranted but Precluded ruling from the US Fish and Wildlife Service.
August 12, 2004	Removed from the "Candidate" species list.

	Nı	Number of Times Sighted			
Group	1	2	3	>3	Total
Amphibians	9	1	0	0	10
Reptiles	8	6	0	1	15
Birds	53	16	14	18	101
Mammals	15	13	4	6	38
Total	85	36	18	25	164

Table 3. Synopsis of vertebrate species sightings on black-tailed prairie dog towns from the literature (Koford 1958; Tyler 1968; Campbell and Clark 1981; Agnew et al. 1986; Reading et al. 1989).

Table 4. Historic and current extent of prairie dog coverage in all states encompassing their range. Percent 1/4 historic begins calculations assuming only 25% of estimated historic acreage actually existed. Even if historic estimates of prairie dog abundance were off by 25%, dramatic declines are still evident (modified from Van Pelt 1999 and Luce 2002).

State	Historic	<sup>1</sup> ⁄4 Historic	Current	% Historic	% ¼ Historic
Arizona	7,047,137	1,761,784	0	0	0
Colorado	27,352,880	6,838,220	631,102	2.31	9.23
Kansas	35,835,079	8,958,770	130,521	0.36	1.46
Montana	60,442,757	15,110,689	90,000	0.15	0.6
Nebraska	36,035,433	9,008,858	80,000	0.22	0.89
North Dakota	11,045,269	2,761,317	20,500	0.19	0.74
New Mexico	39,021,449	9,755,362	60,000	0.15	0.62
Oklahoma	21,606,120	5,401,530	64,214	0.3	1.19
South Dakota	29,262,553	7,315,638	160,000	0.55	2.19
Texas	78,592,452	19,648,113	177,000	0.23	0.9
Wyoming	22,067,599	5,516,900	125,000	0.57	2.27
Total	368,308,727	92,077,182	1,861,436	0.51	2.02

# **Figure Legends:**

- Figure 1. Geographic distribution of the five prairie dog species in North America (modified from Hoogland 1995).
- Figure 2. Until recent centuries, the geographic range of the black-tailed prairie dog remained remarkably stable throughout much of the Pleistocene and Holocene (Graham 1986; Graham et al. 1996; Graham and Lundelius 1994). Symbols represent paleontologic records of the species, whereas the shaded area represents a reconstruction of the historic range at 200 years ago.

Figure 1

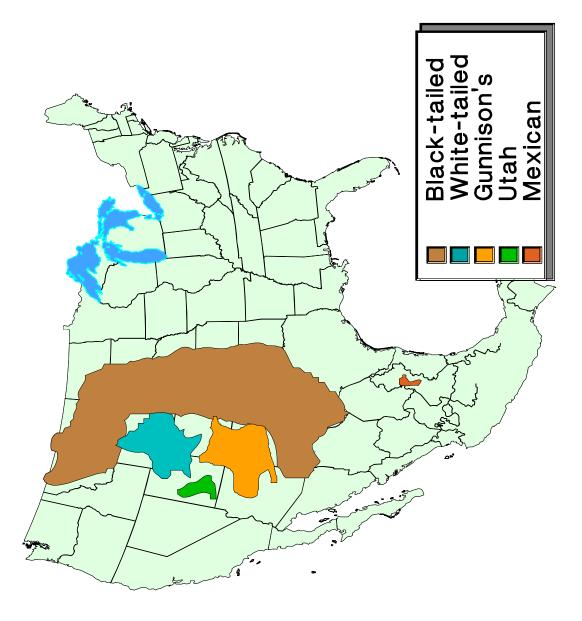
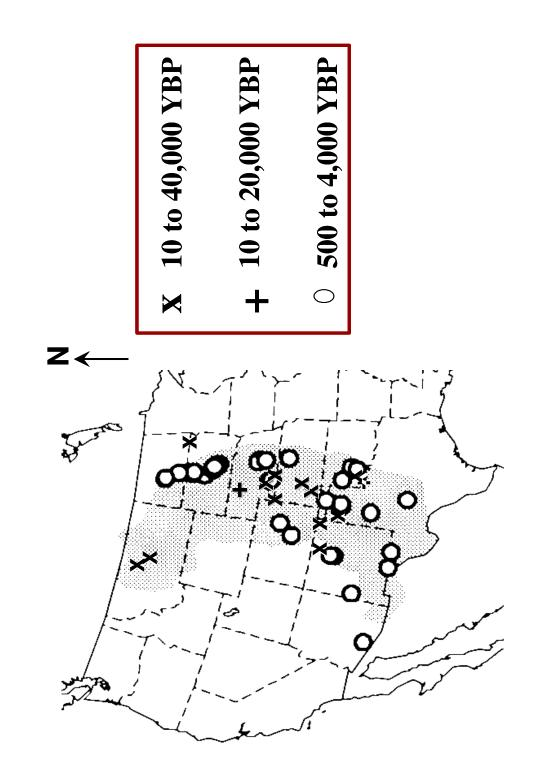


Figure 2



# Avian Communities Associated with Black-tailed Prairie Dogs on the Shortgrass Plains

Gregory A. Smith<sup>1,3</sup> and Mark V. Lomolino<sup>2</sup>

<sup>1</sup>Department of Zoology and Oklahoma Biological Survey, University of Oklahoma,

Norman, Oklahoma 73019 USA

<sup>2</sup>Department of Environmental and Forest Biology, State University of New York College

of Environmental Science and Forestry, Syracuse, New York 13210 USA

<sup>3</sup>Present address of GAS: Department of Biology, University of Akron, Akron, OH

44325-3908 USA

Running head: Avian communities on prairie dog towns

Formatted for Oecologia

**Abstract** We tested the hypothesis that black-tailed prairie dogs influence avian community structure on the shortgrass prairie. We surveyed 36 prairie dog towns and 36 paired sites without prairie dogs during summer and fall of 1997, 1998, and 1999 in the Oklahoma Panhandle. Our surveys totaled 9,040 individual observations for 73 avian species. Significantly distinct avian communities were present on prairie dog towns when compared to sites within four different macrohabitats of the surrounding landscape: open rangeland, scrub/sandsage (Artemisia filifolia) habitats, Conservation Reserve Program (CRP) plots, and fallow crop fields. Relative densities of all bird species combined was higher on prairie dog towns versus paired sites in summer and fall. Mean species richness of birds was significantly higher on prairie dog towns than paired sites during summer, but there were no significant differences in fall. Open rangeland had the highest mean species richness in fall. Assemblages of avian communities differed significantly between prairie dog towns and the four macrohabitat types during summer. Burrowing owls (Athene cunicularia), killdeer (Charadrius vociferous), horned larks (Eremophila alpestris), and meadowlarks (Sturnella spp.) were positively and significantly associated with prairie dog towns during summer, while horned larks and ferruginous hawks (Buteo *regalis*) were significantly associated with prairie dog towns during fall. Even in their current remnant state, black-tailed prairie dogs continue to play a significant role in the assembly of ecological communities across the Great Plains. Conservation of prairie dogs goes well beyond a single species, and is an important strategy for the preservation of the prairie ecosystem as a whole.

**Keywords** Biological diversity • Conservation • Fragmentation • Grassland birds • Keystone species

## Introduction

A small percentage of North American birds are endemic to the Great Plains (Udvardy 1958; Mengel 1970). As a group, grassland birds have shown more significant declines over the past 30 years than any other avian guild (Askins 1993; Knopf 1994, 1996a). Seven of 12 endemic avian species of the Great Plains have steadily declined in recent decades (Table 1; Knopf 1996a; Peterjohn and Sauer 1999). Likewise, 14 of 25 more widespread grassland species have also shown declines (Table 1). One reason for such declines is alteration in the vegetative structure of Great Plains grasslands (Knopf 1994).

Historically, the Great Plains were a "shifting mosaic" of habitat patches shaped by fire and grazing by large and small herbivores. Having evolved in variable fire and grazing regimes, avian grassland endemic birds thus display a range of preferences for disturbance frequency; from mountain plovers (*Charadrius montanus*) nesting on intensively grazed bare ground, to long-billed curlews (*Numenius americanus*) and lark buntings (*Calamospiza melanocorys*) choosing moderately grazed patches, to Cassin's sparrows (*Aimophila cassinii*) breeding in shrubby habitat with little or no grazing (Knopf 1996a and b; Askins 2000). Today, anthropogenic changes to the landscape have homogenized the ecosystem in which these species evolved (Lomolino et al. 2001; see also Lockwood and McKinney 2001). The suppression of fire, conversion of native prairie to agricultural land, and reduction of grazing guilds of the prairie have significantly and permanently altered the landscape on which these birds depend. Fire and grazing by large, native herbivores may, in fact, be functionally extinct processes on the plains (Knopf 1994; McPherson 1995), and the current role of the once dominant, small herbivore – prairie dogs – has recently been brought to the forefront of grassland conservation (Wuerthner 1997; Miller and Cully 2001).

The black-tailed prairie dog (*Cynomys ludovicianus*) is one of five members of the genus Cynomys (Order Rodentia, Family Sciuridae) found only in North America (Hoogland 1996). Black-tailed prairie dogs have the widest distribution of any prairie dog species and are the only prairie dog species occurring in Oklahoma (Fig. 1). (Use of the term prairie dog for the remainder of this chapter will refer to black-tailed prairie dogs). Prairie dogs are ecosystem engineers (Lawton and Jones 1995) and appear to be keystone species, strongly influencing community structure and creating a dynamic landscape across short and mixed-grass prairies (Kotliar et al. 1999; Kotliar 2000; Miller et al. 2000; Lomolino and Smith 2004). Prairie dogs create and maintain a unique habitat by keeping vegetation clipped low to the ground and by construction of extensive, underground tunnel systems. Other species use dog towns as foraging sites, use burrows as dens or refugia from predators or severe weather, or use prairie dogs themselves as prey. A number of grassland species may be closely associated with prairie dog towns (Reading et al. 1989; Hoogland 1996) which, until the previous century, constituted some of the most expansive and predictable resources and refugia for Great Plains species (see Goodwin 1995). Many vertebrates generally considered to be town associates are species of special concern, including several members of the grassland bird assemblage:

burrowing owl (*Athene cunicularia*), mountain plover, golden eagle (*Aquila chrysaetos*), ferruginous hawk (*Buteo regalis*), Swainson's hawk (*B. swainsoni*), prairie falcon (*Falco mexicanus*), lesser prairie-chicken (*Tympanuchus pallidicinctus*), and long-billed curlew (Butts 1976; Knowles et al. 1982; Allison et al. 1995; Desmond et al. 1995; Barko et al. 1999). In addition, numerous non-volant terrestrial vertebrates of conservation concern are positively associated with prairie dog towns, including tiger salamander (*Ambystoma tigrinum*), prairie rattlesnake (*Crotalus viridis*), ornate box turtle (*Terrapene ornata*), black-footed ferret (*Mustela nigripes*) and swift fox (*Vulpes velox*) (Tyler 1968; Agnew et al. 1986; Shackford and Tyler 1991; Sidle et al. 2001).

Black-tailed prairie dogs are now sparsely distributed across their historic range, and their numbers have been drastically reduced as a result of habitat loss, poisoning campaigns, and outbreaks of sylvatic plague (*Yersinia pestis*) (Miller and Cully 2001). Prairie dog towns are believed to have covered from 40-100 million hectares around the turn of the century, but cover less than 5% of this area today (Miller et al. 1994). Our recent surveys of towns in Oklahoma have also documented declines within the past 10-15 years (Lomolino and Smith 2001). In the Panhandle alone, areal coverage of prairie dog towns during this period has been reduced by almost 45%. The remaining towns are becoming increasingly smaller, fragmented, and more isolated.

Here we test the hypothesis that prairie dogs, even with their presently fragmented distribution, continue to influence local community structure on the shortgrass prairie. In particular, we hypothesize that the species composition, richness, and abundance of bird species differs between prairie dog towns and their adjacent habitat patches. We also

discuss the relevance of observed patterns in avian community structure for conserving the character of Great Plains ecosystems.

## Materials and methods

## Study site

All field work was in the Oklahoma Panhandle, which is a transition zone from mixed grass prairies in the east to shortgrass prairies in the west. The Panhandle is a three county area covering 14,737 km<sup>2</sup> surrounded by the body of the state of Oklahoma, Kansas, Colorado, New Mexico, and Texas. Mean annual precipitation falls from approximately 60 cm in the east to 40 cm in the far west. Elevation rises from approximately 730 m in the east to 1516 m in the west.

Historically, much of the Panhandle was shortgrass plains dominated by buffalo grass (*Buchloe dactyloides*) and blue grama (*Bouteloua gracilis*) (Blair and Hubbell 1938; Sims and Risser 2000) along with dense concentrations of sand sage (*Artemisia* spp.) in the east. Over the past two centuries, agricultural development and cattle ranching have expanded westward (see Ramankutty and Foley 1999) across the region leaving some remnants of native prairie, fragmented prairie dog towns, and riparian corridors sparsely distributed amongst large parcels of cropland. Rocky mesas are a prominent feature of the extreme western portion of the panhandle. Today, approximately 20-40% of potential natural vegetation remains in this region (Sieg et al. 1999). Survey methods

Paired community studies were conducted in summer and fall of 1997, 1998, and 1999 (Fig. 1). Summer surveys were done between mid-May and early August, while fall surveys were conducted from mid-November to mid-December. Prairie dog towns were located from previous roadside surveys conducted across the panhandle region of Oklahoma (Lomolino and Smith 2001) as well as from information from land owners and Game Wardens. Permission was obtained for every site used. Once a prairie dog town was located, we searched for a paired habitat site (without prairie dogs) within the surrounding habitat matrix, between 0.6 and 8.0 km of the town, and obtained permission to use the site. Paired sites were located using roadside surveys extending out from the focal prairie dog town and were classified using habitat measurements (see below) and visual observations as open rangeland (shortgrass prairie in the absence of prairie dogs), scrub/sandsage, CRP grasses (Conservation Reserve Program, primarily Bothriochloa ischaemum), or fallow crop field. Including prairie dog towns we identified five macrohabitat types. During each summer we conducted avian surveys at 12 prairie dog towns and 12 paired sites resulting in 36 total dog towns and 36 total paired sites (19) open rangeland, 8 scrub/sandsage, 6 fallow crop field, and 3 CRP) over three years combined. During each fall, we repeated surveys at half of these sites for a total of 6 prairie dog towns and 6 paired sites per fall, and 18 towns and 18 paired sites (10 open rangeland, 6 scrub/sandsage, and 2 CRP) total during all fall surveys. Therefore, we conducted 108 survey sessions (72 summer, 36 fall) combining all sites, years, and seasons. Prairie dog towns ranged in size from 9.0 to 211.0 ha and paired sites were

habitat patches at least as large as the dog town it was paired with.

Avian surveys were conducted as variable distance line transects, using modifications of Emlen's (1971; 1977) methods (Bibby et al. 1992). A transect 300 to 700 m long was established on each prairie dog town based on the size of that town. Birds were recorded within band widths of 10 m, 25 m, 50 m, 100 m, 150 m, and 150+ m from the center line. Survey protocol and transect dimensions were exactly duplicated on paired sites. Each transect was walked twice in the morning within 2-3 hours of sunrise and twice in the evening within 2-3 hours of sunset (432 total bird counts were performed in > 220 hours of surveys). Counts were conducted on a prairie dog town and its paired site on two consecutive mornings and evenings. Count order was reversed so that if a prairie dog town was counted first one morning, the paired site would be counted first the second morning. Count order in the evening was also reversed. All counts were conducted by a single observer (GAS) using 10x25 binoculars, a 15x-60x spotting scope, data sheets, and a field guide. Transects were walked slowly with occasional stops such that each count lasted 30-45 min. Individual birds were recorded by sight and call to species within a specific band width from the center line. The observer was allowed to move away from the center line, but the position of the individual bird was always recorded as distance from the center line and not distance from the observer. Avian densities were calculated using the program DISTANCE with the half-normal cosine detection function and all data truncated to include only observations within 150 m of the center line (Thomas et al. 1998). For these analyses, all observations from the four counts were combined and transect length was multiplied by four. This was done in order to reduce problems of duplicating counts of individuals, but renders our results as relative densities of individuals.

Habitat measurements were taken as point counts along each transect. Regardless of transect length, 20 stops were established along the transect. Counting the initial starting point, each transect had 21 stops. At each stop, a 10 m rope with a knot at 1 m intervals was laid perpendicular to the transect to the left and to the right. Therefore, habitat measurements were taken across a 20 m line perpendicular to the center line of the transect. The center point was only counted once so at each stop there were 21 measurement points giving 441 points (21 stops x 21 points at each stop) per transect. At each point, vegetation height was recorded as <10 cm, 11-25 cm, 26-50 cm, 51-75 cm, 76-100 cm, and >100 cm. Vegetation type was also recorded at each point as grass, forb, soil, litter, cacti, yucca, cow patty, shrub/woody, rock, and other. For each site, vegetation was recorded as the percentage of 441 total points within each category listed above.

#### Statistical analyses

Paired t-tests were used to compare mean species richness of avian species on prairie dog towns vs. paired sites. Analyses were also run on a subset of species which are of conservation priority (threatened or endangered, rare, or species of special concern). Repeated measures ANOVA tested for differences between years and between seasons for those species that occurred across years and seasons. To compare relative densities of each species on prairie dog towns vs. paired sites, a resampling program was written using Resampling Stats, version 4.1b4 (Resampling Stats., Inc. 1997; Appendix A). This program tested the hypothesis that relative densities of individual bird species differ significantly between prairie dog towns and paired sites. The program first calculates the observed differences and sum of differences in population densities between each pairing of the actual data and then calculates the observed number of times the relative density of that species was higher on the prairie dog town vs. its paired site. The data are then pooled and shuffled. Half of the observations are selected (regardless of identity as a prairie dog town or a paired site) and paired with the remaining half. Differences and sums of differences are calculated for this random data set, and the program calculates the number of times values in the first set of shuffled observations ("prairie dog towns") exceed those of the second set ("paired sites"). These values are compared to those for the observed data where treatment effects (prairie dog town vs. non-town site) were preserved. The program repeats these routines 10,000 times and calculates the number of iterations in which the sum of differences were higher, the same, or lower than the observed sum of differences. P-values were calculated as the proportion of randomized iterations greater than or equal to the observed (unshuffled) data.

To test the hypothesis that prairie dog towns harbor distinct assemblages of birds, we used discriminant function analysis. In order to eliminate problems associated with zero data (i.e., very rare species), we used only species that were recorded on at least 5 pairings of the summer or fall sites. We counted an occurrence as presence on either the dog town or paired site of a particular pairing. The species did not have to occur on both sites of a pair. The analysis was run twice using relative density measures and presence/absence data. First, we treated all paired sites as one macrohabitat and compared prairie dog towns versus paired sites. Second, paired sites were split into separate macrohabitat categories (see above) and all macrohabitats were compared against prairie dog towns as well as against each other. Finally, we used correspondence analysis to investigate differences in environmental characteristics and species composition among macrohabitats. SYSTAT, version 10 (SPSS, Inc. 2000), was used for all statistical analyses except resampling routines.

# Results

Local habitat variables differed significantly between prairie dog towns and paired sites during summer (discriminant function analysis, between groups *F-vaule*<sub>14,57</sub>=14.678, p<0.001) and fall ( $F_{13,22}=7.863$ ; p<0.001). Likewise, for each season there were significant differences in habitat between the five macrohabitats: CRP, fallow crop fields, prairie dog towns, rangeland, and scrub (summer,  $F_{13,55}=17.415$ , p<0.001; fall,  $F_{8,25}=7.348$ , p<0.001; Fig. 2). Thus, the macrohabitats can be considered distinct landscape level treatments in subsequent analyses. Based on the jackknifed classification matrix of the DFA, fallow crop fields, prairie dog towns, and scrub habitats were the most distinct (% classification success=100, 97, and 88, respectively). During fall, prairie dog towns and scrub habitats remained distinct (100% and 83%, respectively).

Seventy-three species of birds were detected during our surveys. Across all seasons, there were 9,040 individual observations. After removing observations >150 m, 7,928 observations remained in the analyses: 5,044 during summer and 2,884 during fall.

Prairie dog towns accounted for 2,817 observations (55.8%) during summer, and 2,175 observations (75.4%) during fall. Typical of these grassland communities, horned larks (*Eremophila alpestris*) and meadowlarks (eastern and western combined, *Sturnella* spp.) accounted for 54.5% of all summer detections (66.2% on prairie dog towns), while horned larks alone accounted for 55.8% of fall detections (68.0% on prairie dog towns) (Kantrud and Kologiski 1982; Knopf 1996a). Although not as abundant as horned larks, grasshopper sparrows (*Ammodramus savannarum*) and meadowlarks accounted for 48.3% of observations on paired sites during summer, while meadowlarks and longspurs (*Calcarius* spp.) dominated paired sites during fall (62.5%).

None of the species used in our analyses exhibited significant differences in relative density across years (repeated measures ANOVA model), thus we combined data within a season across years. Relative densities of all birds, combined, was highest on prairie dog towns, in comparison to all other habitats, during summer and fall (Fig. 2). The high relative density of species in fall was due to very large flocks (mostly horned larks) that gathered at this time of year. Such large flocks, often hundreds of birds, were not observed in summer. When comparing birds across macrohabitats, fallow crop fields and prairie dog towns had the highest relative density of birds in summer, while prairie dog towns and CRP had high abundance levels during fall (Fig. 2). Again, horned larks and meadowlarks were dominant species on prairie dog towns during summer, while grasshopper sparrows were relatively common at paired sites. Horned larks and longspurs were the most abundant fall species.

Avian species richness in summer was significantly higher on prairie dog towns

than at paired sites (data from all summers combined:  $\bar{x}$ =9.5 for prairie dog towns and 8.2 for paired sites; *t*=2.714, *p*=0.010; Fig. 3). There were no significant differences in species richness for fall surveys ( $\bar{x}$ =5.7 for prairie dog towns and 5.6 for paired sites; *t*=0.251, *p*=0.805; Fig. 3). Overall, prairie dog towns and fallow crop fields were the most species-rich summer macrohabitats while rangeland and prairie dog towns had the highest mean richness in fall (Fig. 3).

Similar results were obtained when analyses were limited to species of conservation concern; significant differences in species richness were evident between prairie dog towns and paired sites in summer and fall (summer:  $\bar{x} = 1.7$  for prairie dog towns and 0.4 for paired sites, *t*=6.489, *p*<0.001; fall  $\bar{x}=1.5$  for prairie dog towns and 0.8 for paired sites, *t*=2.608, *p*=0.018; Fig. 3). With burrowing owls removed from the summer analyses, marginally significant differences between prairie dog towns and paired sites relative to richness of species of conservation priority were still observed ( $\bar{x}=0.7$  for prairie dog towns and 0.4 for paired sites, *t*=1.919, *p*=0.063).

Individual species often appeared to prefer or avoid prairie dog towns. Thirteen species detected during summer surveys met the requirements for analysis with the resampling routine. Of these species, burrowing owls (p<0.001), killdeer (p=0.042), horned lark (p=0.003), and meadowlarks (p=0.014) exhibited significant, positive associations with prairie dog towns, while northern bobwhites (*Colinus virginianus*) (p=0.027), Cassin's sparrows (p<0.001), and grasshopper sparrows (p<0.001) were significantly associated with paired sites (all summer data combined). Although not significant, scissor-tailed flycatcher (*Tyrannus forficatus*), brown-headed cowbird

(*Molothrus ater*), and lark sparrow (*Chondestes grammacus*) were more common on prairie dog towns than at paired sites, while Mourning doves (*Zenaida macroura*) were more common on paired sites.

At the community level, discriminant function analysis showed a highly significant difference in species composition of avian assemblages between summer prairie dog towns and paired sites (all paired sites combined as one treatment: using relative density measures, between groups *F*-value<sub>13,58</sub>=6.328, p < 0.001; using presence/absence data,  $F_{30,41}$ =11.965, p<0.001). During fall, avian assemblages were also significantly different based on relative density measures ( $F_{6.29}$ =2.739, p=0.031), but were only marginally significant using presence/absence data ( $F_{12,23}$ =1.885, p=0.092). When paired sites were split into their respective macrohabitats, we detected highly significant differences in summer avian assemblages across the five macrohabitats: prairie dog towns, open rangeland, scrub/sandsage, CRP, and fallow crop fields (overall differences for summer data using relative density data,  $F_{13.55}$ =3.127, p<0.001, Fig. 4; using presence/absence data,  $F_{30.38}$ =3.718, p<0.001, Table 2). All five macrohabitats were identifiable by distinct assemblages of summer species, with jackknifed classification successes for avian communities of 94% for prairie dog towns, 84% rangeland, 75% scrub, 67% CRP, and 50% fallow crop fields. Differences among avian communities across macrohabitats during fall were much less distinct than those for summer surveys (using relative density data,  $F_{6.27}$ =1.047, p=0.421; using presence/absence data,  $F_{12,21}$ =1.361, p=0.142). However, species assemblages at prairie dog towns were significantly different from those inhabiting scrub/sandsage habitat (based on

presence/absence data,  $F_{12,21}$ =3.335, 0.01>p>0.005, Table 3). In addition, prairie dog towns had the highest jackknifed classification success (50%) based on species incidence data during fall. Classification success for avian communities at scrub followed that for prairie dog towns at 33%, and values for range and CRP were 10% and 0%, respectively.

Ordinations of summer avian communities based on correspondence analysis indicated that burrowing owl, scaled quail (*Callipepla squamata*), killdeer, red-tailed hawk (Buteo jamaicensis), and to lesser degrees horned lark, long-billed curlew, and loggerhead shrike (*Lanius ludovicianus*) were positively associated with prairie dog towns (Figs. 5 and 6). Seasonal turnover in the regional species pool is evident, as summer sites (whether prairie dog town or paired site) ordinate together while fall sites plot together (Fig. 5). When summer sites are split into their respective macrohabitats, the association between prairie dog towns and fallow crop fields is clear (Fig. 6). Avian assemblages in fallow crop fields plot near prairie dog towns while range sites, scrub/sandsage, and CRP plot farther away and closer to each other than any are to prairie dog towns or fallow crop fields (Fig. 6). Thus, summer avian assemblages in fallow crop fields appear to most closely resemble prairie dog towns in vegetation structure and the avian species attracted to this habitat type. During fall, ferruginous hawk, golden eagle, American kestrel (Falco sparverius), horned lark, and longspurs were strongly associated with prairie dog towns (Figs. 5 and 7). The raptor complex, with the exception of roughlegged hawk (*Buteo lagopus*) and to a lesser degree northern harrier (*Circus cyaneus*), plotted near prairie dog towns (Fig. 7), a possible indication of the importance of this habitat type as a winter resource for these species.

# Discussion

Birds are particularly sensitive to landscape patchiness (Rotenberry and Wiens 1980; McIntyre 1995). The historic factors shaping the structure of the Great Plains produced a grassland ecosystem characterized by local homogeneity and regional heterogeneity (Collins 1992). Biological diversity of the Great Plains was derived from this heterogeneity, and black-tailed prairie dogs were a major factor shaping the landscape (Miller et al. 1994). Prairie dogs produce a homogeneous "lawn" of grasses and forbs within an individual town surrounded by significantly different habitats (Whicker and Detling 1988; Weltzin et al. 1997). A number of species depend on these homogeneous patches (Sharps and Uresk 1990) and this has led many ecologists to refer to them, we feel justifiably so, as ecosystem engineers and keystone species (Miller et al. 1994; Kotliar et al. 1999; Kotliar 2000; Miller et al. 2000). Our studies indicate that even after being reduced to less than five percent of their historic range, prairie dog towns in western Oklahoma continue to be inhabited by distinct assemblages of avian species.

Patterns reported here are consistent with those obtained during similar studies of vertebrate species and prairie dog towns (Agnew et al. 1986; Barko et al. 1999; Manzano-Fischer et al. 1999; Winter et al. 1999a; Kretzer and Cully 2001). Our results for avian communities are also consistent with our concurrent studies of mammal, reptile, and amphibian communities at these sites (Lomolino and Smith 2004). That is, prairie dog towns were inhabited by a highly distinct assemblage of these vertebrate species (including species of conservation priority). Non-volant, terrestrial vertebrates strongly associated with prairie dog towns included American badgers (*Taxidea taxus*), thirteen-

lined ground squirrels (Spermophilus tridecemlineatus), domestic cattle (Bos taurus), cottontail rabbits (Sylvilagus spp.), coyotes (Canis latrans), northern grasshopper mice (Onychomys leucogaster), swift fox, pronghorn (Antilocapra americana), and prairie rattlesnakes (Lomolino and Smith 2004). We found these differences despite, not just the decimation of prairie dog towns, but also the homogenization of species pools across the Great Plains. Before the turn of the century, this list of town associates likely would have included black-footed ferrets, and perhaps bison (Bison bison), elk (Cervus elaphus), wolves (*Canis lupus*), and grizzly bears (*Ursus arctos*) (Benedict et al. 1996). Further, the particular species of vertebrates associated with prairie dog towns and their relative use of dog towns versus paired sites, appear to be variable across regions and their species pools, and also across seasons and multi-annual variation in climate. Previous studies have suggested that the influence of prairie dog towns on habitat choice of grassland birds may be related to precipitation (Barko et al. 1999; Winter et al. 1999a and 1999b). Particularly in mixed-grass prairie, during dry years, vegetation characteristics within paired habitats may not differ much from prairie dog towns. However, during wet years when grasses are taller, prairie dog towns and their associated communities become more distinctive.

We found that seasonal differences in bird communities were more apparent than yearly differences. Prairie dog towns were distinct from all other macrohabitat types during summer (Table 2). This strong distinction was driven not only by species that were positively associated with prairie dog towns (e.g. burrowing owls, horned larks, killdeer, and long-billed curlews), but also by species associated with paired habitats (e.g. Cassin's sparrows, grasshopper sparrows, lark buntings, northern bobwhites, and western kingbirds (*Tyrannus verticalis*)). Avian communities at prairie dog towns were less distinct from paired sites during fall, however. Meadowlarks, for example, were associated with prairie dogs during summer, but not fall. Loggerhead shrikes showed a similar pattern. We also observed a significant reduction of the regional species pool from summer to fall. That is, species lost due to migration out of the region are not replaced at an equal rate by species moving into the region from farther north. Mean richness during summer was 9.5 and 8.3 for prairie dog towns and paired sites, respectively (Fig. 3). During fall, mean richness dropped to 5.7 for prairie dog towns and 5.6 for paired sites (Fig. 3).

Despite the lack of overall patterns in richness for fall species, species of conservation priority continued to show higher diversity on prairie dog towns than paired sites. Therefore, the role of prairie dogs in winter communities should not be underestimated. For species that depend on prairie dog burrows for winter roosting (e.g. burrowing owls; Butts 1976) or depend on prairie dogs as a prey item (e.g. ferruginous hawks; Allison et al. 1995; Bak et al. 2001), prairie dog towns may be an important overwintering resource. As such, these species were highly associated with prairie dog towns across seasons (Fig. 5). These species continue to depend on prairie dogs and, therefore, our conservation focus should not be limited to breeding communities. Unlike neotropical migrants that winter into South America, grassland birds winter mostly within the Great Plains (Knopf and Samson 1995). Winter ecology of these species has not been well studied (Knopf 1994). Seasonal changes in species pools, population dynamics, and ecological interactions among species dependent on prairie dog towns or paired sites are important topics for future research. Abundance, richness, and species composition of grassland birds likely varies across the vast, Great Plains region. Therefore, a comparative study using standardized ecological surveys across the historic range of black-tailed prairie dogs will likely provide some key insights into the ecological role, both past and present, of this native community.

Historically, patchiness on the Great Plains was not static, but shifted dynamically in response to unpredictable droughts, irregular fire events, non-random grazing by nomadic large herbivores (Wallace et al. 1995), and correspondingly intense grazing by small herbivores (Vinton and Collins 1997). Fire is now controlled and limited in its extent, and native large grazing guilds have been replaced by domestic cattle. The Great Plains are becoming a more simplified ecological system (Ostlie et al. 1997), one perhaps less capable of renewing itself and adapting to environmental change (Tilman et al. 1996). We believe it is clear that even in their current remnant state, black-tailed prairie dogs play a significant role in the assembly of ecological communities across the Great Plains. Prairie dogs increase diversity on the plains and as a result, increase the complexity of interactions between plant and animal species found there. Prairie dog towns themselves may function as biodiversity islands for certain species groups and as seasonal refugia for other groups. As such, conservation of prairie dogs goes well beyond a single species, but is an important strategy for the preservation of the prairie ecosystem as a whole.

59

Acknowledgments R. Channell, T. A. Franklin, E. Johnson, M. Le, J. Moodie, R. Ramirez, and D. Vu helped with field surveys. I. Butler, R. Channell, T. A. Franklin, D. Hough, E. Johnson, D. Perault, and D. Vu provided assistance with various aspects of data entry and analysis. We thank D. Musick of the U.S. Forest Service and L. Green, M. Crocker, N. Erdman, and D. Watson of the Oklahoma Department of Wildlife Conservation for providing access to federal and state lands and for assistance finding possible sites to survey. We sincerely appreciate the many private landowners that allowed us to conduct surveys on their property. We are grateful to the University of Oklahoma, Department of Zoology, and the Oklahoma Biological Survey for access to resources and vehicles. This research was funded by a National Science Foundation (NSF) grant (DEB-9622137), two Research Experience for Undergraduates (REU) supplements from NSF (DEB-9820439, and DEB-9942014), and two faculty enrichment grants from the College of Arts and Sciences of the University of Oklahoma to M. V. Lomolino, and a George Miksch Sutton Scholarship in Ornithology and grants from the Department of Zoology and Graduate Student Senate of the University of Oklahoma to G. A. Smith.

# References

Agnew WD, Uresk W, Hansen RM (1986) Flora and fauna associated with prairie dog colonies and adjacent ungrazed mixed-grass prairie in western South Dakota. J Range Manage 39:135-139

Allison PS, Leary AW, Bechard MJ (1995) Observations of wintering Ferruginous

Hawks (*Buteo regalis*) feeding of prairie dogs (*Cynomys ludovicianus*) in the Texas Panhandle. Texas J Sci 47:235-237

- Askins RA (1993) Population trends in grassland, shrubland, and forest birds in eastern North America. Current Ornithol 11:1-34
- Askins RA (2000) Restoring North America's birds: lessons from landscape ecology. Yale University Press, New Haven, CT

Bak JM, Boykin KG, Thompson BC, Daniel DL (2001) Distribution of wintering
Ferruginous Hawks (*Buteo regalis*) in relation to black-tailed prairie dog
(*Cynomys ludovicianus*) colonies in southern New Mexico and northern
Chihuahua. J Raptor Res 35:124-129

- Barko VA, Shaw JH, Leslie DM, Jr. (1999) Birds associated with black-tailed prairie dog colonies in southern shortgrass prairie. Southwest Nat 44:484-489
- Benedict RA, Freeman PW, Genoways HH (1996) Prairie legacies Mammals. In:Samson FB, Knopf FL (eds) Prairie conservation. Island Press, Washington,D.C., pp 149-166

Bibby CJ, Burgess ND, Hill DA (1992) Bird census techniques. Academic Press, London Blair WF, Hubbell TH (1938) The biotic districts of Oklahoma. Am Mid Nat 20:425-454

Butts KO (1976) Burrowing Owls wintering in the Oklahoma Panhandle. Auk 93:510-

516

Cid MS, Detling JK, Whicker AD, Brizuela MA (1991) Vegetational responses of a mixed-grass prairie site following exclusion of prairie dogs and bison. J Range Manage 44:100-105

- Collins SL (1992) Fire frequency and community heterogeneity in tallgrass prairie vegetation. Ecology 73:2001-2006
- Collins SL, Gibson DJ (1990) Effects of fire on community structure in tallgrass and mixed-grass prairie. In: Collins SL, Wallace LL (eds) Fire in North American tallgrass prairies. University of Oklahoma Press, Norman, OK pp 81-98
- Coppock DL, Ellis JE, Detling JK, Dyer MI (1983) Plant-herbivore interactions in a North American mixed-grass prairie II. Responses of bison to modification of vegetation by prairie dogs. Oecologia 56:10-15
- Coppock DL., Detling JK (1986) Alteration of bison and black-tailed prairie dog grazing interaction by prescribed burning. J Wildl Manage 50:452-455
- Desmond MJ, Savidge JA, Seibert TF (1995) Spatial patterns of Burrowing Owl (Speotyto cunicularia) nests within black-tailed prairie dog (Cynomys ludovicianus) towns. Can J Zool 73:1375-1379
- Emlen JT (1971) Population densities of birds derived from transect counts. Auk 88:323-342
- Emlen JT (1977) Estimating breeding season bird densities from transect counts. Auk 94:455-468
- Goodwin HT (1995)Pliocene-Pleistocene biogeographic history of prairie dogs, genus *Cynomys* (Sciuridae). J Mammal 76:100-122
- Hartnett DC, Steuter AA, Hickman KR (1997) Comparative ecology of native and introduced ungulates. In: Knopf FL, Samson FB (eds) Ecology and conservation of Great Plains vertebrates. Springer, New York, pp 72-101

- Hoogland JL (1995) The black-tailed prairie dog: social life of a burrowing mammal. University of Chicago Press, Chicago
- Hoogland JL (1996) Cynomys ludovicianus. Mammalian Species Account No. 535. American Society of Mammalogists
- Kantrud HA, Kologiski RL (1982) Effects of soils and grazing on breeding birds of uncultivated upland grasslands of the northern Great Plains. Wildlife Research Report 15. U.S. Department of the Interior, Fish and Wildlife Service, Washington, D.C.
- Knopf FL (1994) Avian assemblages on altered grasslands. Studies Avian Biol 15:247-257
- Knopf FL (1996a) Prairie legacies Birds. In: Samson FB, Knopf FL (eds) Prairie conservation. Island Press, Washington, D.C., pp 135-148
- Knopf FL (1996b) Mountain Plover (*Charadrius montanus*). In: Poole A, Gill F (eds)The Birds of North America, No. 211. The Birds of North America, Inc.,Philadelphia, PA
- Knopf FL, Samson FB (1995) Conserving the biotic integrity of the Great Plains. In:
  Johnson SR, Bouzaher A (eds) Conservation of Great Plains ecosystems:
  current science, future options. Kluwer Academic Publishers, Boston, MA, pp 121-133
- Knowles CJ (1986) Some relationships of black-tailed prairie dogs to livestock grazing. Great Basin Nat 46:198-203

Knowles CJ, Stoner CJ, Gieb SP (1982) Selective use of black-tailed prairie dog towns by

Mountain Plovers. Condor 84:71-74

Koford CB (1958) Prairie dogs, whitefaces, and blue grama. Wildl Monogr 3:1-78

- Kotliar NB (2000) Application of the new keystone-species concept to prairie dogs: how well does it work? Conserv Biol 14:1715-1721
- Kotliar NB, Baker BW, Whicker AD, Plumb G (1999) A critical review of assumptions about the prairie dog as a keystone species. Environ Manage 24:177-192
- Kretzer JE, Cully JF, Jr. (2001) Effects of black-tailed prairie dogs on reptiles and amphibians in Kansas shortgrass prairie. Southwest Nat 46:171-177
- Krueger K (1986) Feeding relationships among bison, pronghorn, and prairie dogs: an experimental analysis. Ecology 67:760-770
- Lawton JH, Jones CG (1995) Linking species and ecosystems: organisms as ecosystem engineers. In: Jones CG, Lawton JH (eds) Linking species and ecosystems. Chapman & Hall, New York, pp 141-150
- Lockwood JL, McKinney ML (eds) (2001) Biotic homogenization. Kluwer Academic / Plenum Publishers, New York
- Lomolino MV, Channell R, Perault DR, Smith GA (2001) Downsizing nature: anthropogenic dwarfing of species and ecosystems. In: Lockwood JL, McKinney ML (eds) Biotic homogenization. Kluwer Academic / Plenum Publishers, New York, pp 223-243
- Lomolino MV, Smith, GA (2001) Dynamic biogeography of prairie dog (*Cynomys ludovicianus*) towns near the edge of their range. J Mammal 82:937-945
   Lomolino MV, Smith GA (2004) Terrestrial vertebrate communities at black-tailed

prairie dog (Cynomys ludovicianus) towns. Biol Conserv 115:89-100.

- McIntyre NE (1995) Effects of forest patch size on avian diversity. Landscape Ecol 10:85-99.
- McNaughton SJ (1984) Grazing lawns: animals in herds, plant form, and coevolution. Am Nat 124:863-886
- McNaughton SJ (1985) Ecology of a grazing system: the Serengeti. Ecol Monogr 55:259-294
- McPherson GR (1995) The role of fire in the desert grasslands. In: McClaran MP, Van Devender TR (eds) The desert grassland. University of Arizona Press, Tucson, AZ pp 130-151
- Manzano-Fischer P, List R, Ceballos G (1999) Grassland birds in prairie-dog towns in northwestern Chihuahua, Mexico. Studies Avian Biol 19:263-271
- Mengel RM (1970) The North American central plains as an isolating agent in bird speciation. In: Dort W, Jr., Jones JK, Jr. (eds) Pleistocene and recent environments of the central Great Plains. University Press of Kansas, Lawrence, KS pp 279-340
- Miller B, Ceballos G, Reading R (1994) The prairie dog and biotic diversity. Conserv Biol 8:677-681
- Miller B, Reading R, Hoogland J, Clark T, Ceballos G, List R, Forrest S, Hanebury L, Manzano P, Pacheco J, Uresk D (2000) The role of prairie dogs as keystone species: response to Stapp. Conserv Biol 14:318-321

Miller SD, Cully JF, Jr. (2001) Conservation of black-tailed prairie dogs (Cynomys

*ludovicianus*). J Mammal 82:889-893

- O'Meilia ME, Knopf FL, Lewis JC (1982) Some consequences of competition between prairie dogs and beef cattle. J Range Manage 35:580-585
- Ostlie WR, Schneider RE, Aldrich JM, Faust TM, McKim RLB, Chaplin SJ (1997) The status of biodiversity in the Great Plains. The Nature Conservancy, Arlington, VA
- Peterjohn BG, Sauer JR (1999) Population status of North American grassland birds from the North American Breeding Bird Survey, 1966-1996. Studies Avian Biol 19:27-44
- Ramankutty N, Foley JA (1999) Estimating historical changes in land cover: North American croplands from 1850 to 1992. Global Ecol Biogeog 8:381-396
- Reading RP, Beissinger SR, Grensten JJ, Clark TW (1989) Attributes of black-tailed prairie dog colonies in northcentral Montana, with management recommendations for the conservation of biodiversity. In: Clark TW, Hinckley D, Rich T (eds) The prairie dog ecosystem: managing for biological diversity. Montana BLM Wildlife Technical Bulletin No. 2, Bureau of Land Management, Billings, MT, pp 13-27.

Resampling Stats, Inc. (1997) Resampling Stats, version 4.1b4. Arlington, VA

- Rotenberry JT, Wiens JA (1980) Habitat structure, patchiness, and avian communities in North American steppe vegetation: a multivariate analysis. Ecology 61:1228-1250.
- Seastedt TR, Ramundo RA (1990) The influence of fire on belowground processes of tallgrass prairie. In: Collins SL, Wallace LL (eds) Fire in North American

tallgrass prairies. University of Oklahoma Press, Norman, OK, pp 99-117

- Shackford JS, Tyler JD (1991) Vertebrates associated with black-tailed prairie dog colonies in Oklahoma. Report submitted to the Oklahoma Department of Wildlife Conservation, Oklahoma City, OK
- Sharps JC, Uresk DW (1990) Ecological review of black-tailed prairie dogs and associated species in western South Dakota. Great Basin Nat 50:339-345
- Sidle JG, Johnson DH, Euliss BR (2001) Estimated areal extent of colonies of blacktailed prairie dogs in the northern Great Plains. J Mammal 82:928-936
- Sieg CH, Flather CH, McCanny S (1999) Recent biodiversity patterns in the Great Plains: implications for restoration and management. Great Plains Res 9:277-313
- Sims PL, Risser PG (2000) Grasslands. In: Barbour MG, Billings WD (eds) North American terrestrial vegetation, 2<sup>nd</sup> edition. Cambridge University Press, Cambridge, pp 324-356

SPSS, Inc. (2000) SYSTAT, version 10. SPSS Science, Chicago

- Thomas L, Laake JL, Derry JF, Buckland ST, Borchers DL, Anderson DR, Burnham KP,
  Strindberg S, Hedley SL, Burt ML, Marques FFC, Pollard JH, Fewster RM (1998)
  Distance 3.5. Research Unit for Wildlife Population Assessment, University of
  St. Andrews, UK (Available: http://www.ruwpa.st-and.ac.uk/distance/)
- Tilman D, Wedin D, Knops J (1996) Productivity and sustainability influenced by biodiversity in grassland ecosystems. Nature 379:718-720
- Tyler JD (1968) Distribution and vertebrate associates of the black-tailed prairie dog in Oklahoma. Ph.D. Dissertation, University of Oklahoma, Norman, OK

- Udvardy MDF (1958) Ecological and distributional analysis of North American birds. Condor 60:50-66
- Vinton MA, Collins SL (1997) Landscape gradients and habitat structure in native grasslands of the central Great Plains. In: Knopf FL, Samson FB (eds) Ecology and conservation of Great Plains vertebrates. Springer, New York, pp 3-19
- Vinton MA, Hartnett DC, Finck EJ, Briggs JM (1993) Interactive effects of fire, Bison (*Bison bison*) grazing and plant community composition in tallgrass prairie. Am Mid Nat 129:10-18
- Wallace LL, Turner MG, Romme WH, O'Neill RV, Wu Y (1995) Scale of heterogeneity of forage production and winter foraging by elk and bison. Landscape Ecol 10:75-83
- Weltzin JF, Dowhower SL, Heitschmidt RK (1997) Prairie dog effects on plant community structure in southern mixed-grass prairie. Southwest Nat 42:251-258
- Whicker AD, Detling JK (1988) Ecological consequences of prairie dog disturbances. Bioscience 38:778-785
- Winter SL, Cully JF, Jr., Pontius JS (1999a) Influence of prairie dog colonies and climatic variation on bird communities in Kansas shortgrass prairie. In: Thorpe J, Steeves TA, Gollop M (eds) Proceedings of the fifth prairie conservation and endangered species conference. Provincial Museum of Alberta, Edmonton, Alberta, pp 374
- Winter SL, Cully JF, Jr., Pontius JS (1999b) Influence of prairie dogs on vegetation in Kansas shortgrass prairie. In: Thorpe J., Steeves TA, Gollop M (eds) Proceedings

of the fifth prairie conservation and endangered species conference. Provincial Museum of Alberta, Edmonton, Alberta, pp 375-379

Wuerthner G (1997) Viewpoint: the black-tailed prairie dog - headed for extinction? J

Range Manage 50:459-466

	Passermes
Primary Spec	Primary Species (Endemics)
Ferruginous Hawk (Buteo regalis)	Sprague's Pipit (Anthus spragueü)
Mountain Plover (Charadrius montanus)	Cassin's Sparrow (Aimophila cassinii)
Long-billed Curlew (Numenius americanus)	Baird's Sparrow (Ammodramus bairdii)
*Marbled Godwit (Limosa fedoa)	Lark Bunting ( <i>Calamospiza melanocorys</i> )
*Wilson's Phalarope (Phalaropus tricolor)	Chestnut-collard Longspur (Calcarius ornatus)
*Franklin's Gull (Larus pipixcan )	McCown's Longspur (Calcarius mcccownii)
	Secondary Species (More Widespread)
Mississippi Kite (Ictinia mississippiensis)	Horned Lark ( <i>Eremophila alpestris</i> )
Northern Harrier (Circus cyaneus)	*Sage Thrasher (Oreoscoptes montanus)
Swainson's Hawk (Buteo swainsoni)	*Green-tailed Towhee (Pipilo chlorurus)
Prairie Falcon (Falco mexicanus)	Clay-colored Sparrow (Spizella pallida)
Greater Prairie-Chicken (Tympanuchus cupido)	*Brewer's Sparrow (Spizella breweri)
Lesser Prairie-Chicken (Tympanuchus pallidicinctus)	Lark Sparrow (Chondestes grammacus)
Sharp-tailed Grouse (Tympanuchus phasianellus)	*Sage Sparrow (Amphispiza belli)
*Sage Grouse (Centrocercus spp.)	Grasshopper Sparrow (Ammodramus savannarum)
Upland Sandpiper (Bartramia longicauda)	Henslow's Sparrow (Ammodramus henslowii)
Short-eared Owl (Asio flammeus)	Savannah Sparrow (Passerculus sandwichensis)
Burrowing Owl (Athene cunicularia )	Vesper Sparrow (Pooecetes gramineus)
	Dickcissel (Spiza americana)
	Eastern Meadowlark (Sturnella magna )

\*Species generally associated with wetlands and sagebrush (Artemisia spp.) habitat of the Great Plains and Great Basin.

Table 2. Between-groups F-matrix based on discriminant function analysis for five macrohabitats in the Oklahoma Panhandle. Data are for avian communities during summers, 1997 to 1999, and were either relative abundance measures or presence/absence data. Bold values are significant to at least the 0.05 level.

<u>Relative Abundance Data (<math>df = 13,55</math>)</u>									
	CRP	Fallow Crop	P-dog	Range	Scrub				
CRP									
Fallow Crop	1.611								
P-dog	1.646	1.844							
Range	0.322	3.016	5.961						
Scrub	1.765	5.486	8.849	3.354					
<u>Presence/Absence Data (<math>df = 30,38</math>)</u>									
	CRP	Fallow Crop	P-dog	Range	Scrub				
CRP									
Fallow Crop	1.654								
P-dog	4.700	2.961							
Range	1.452	2.244	14.013						
Scrub	2.500	2.269	6.183	4.199					

Table 3. Between-groups F-matrix based on discriminant function analysis for five macrohabitats in the Oklahoma Panhandle. Data are for avian communities during falls, 1997 to 1999, and were either relative abundance measures or presence/absence data. Bold values are significant to atleast the 0.05 level.

<u>Relative Abun</u>	<u>dance Data (</u>	<i>df</i> = 6,27)				
	CRP	P-dog	Range	Scrub		
CRP						
P-dog	1.418					
Range	0.550	1.334				
Scrub	0.380	1.936	0.343			
<u>Presence/Absence Data (<math>df = 12,21</math>)</u>						
	CRP	P-dog	Range	Scrub		
CRP						
P-dog	1.228					
Range	0.815	0.841				
Scrub	1.027	3.335	1.609			

#### **Figure Legends**

- Fig. 1 (A) Locations of survey sites in the Oklahoma Panhandle and location of the Panhandle relative to surrounding states. Dark circles represent prairie dog towns, light circles are paired sites. Years (1997, 1998, and 1999) and seasons (summer and fall) are combined. (B) Geographic distribution of the five extant prairie dog species (modified from Hoogland 1995).
- Fig. 2 Plot of discriminant function factor scores for habitat variables at A) 72 summer sites and B) 36 fall sites in the Oklahoma Panhandle during 1997, 1998, and 1999
  . Habitat differed significantly between five macrohabitat types (prairie dog towns, open range, scrub/sandsage, CRP grasses, and fallow crop field) in summer (F<sub>13,55</sub> = 17.415, p < 0.001) and between four macrohabitat types (prairie dog towns, open range, scrub/sandsage, and CRP grasses) in fall (F<sub>8,25</sub> = 7.348, p < 0.001). Explanation of symbols: prairie dog towns; open rangeland; ▲ scrub/sandsage; CRP grasses; ◆ fallow crop fields.</li>
- Fig. 3 Relative density of all observations combined, calculated with DISTANCE from variable distance line transect counts (see Methods), of grassland bird species during summer and fall (1997, 1998, and 1999 combined) on A) prairie dog towns and paired sites (n = 36 sites for each treatment in summer, 18 sites for each treatment in fall) and B) five macrohabitats of the Oklahoma Panhandle (prairie dog towns: n = 36 summer sites, 18 fall sites; open rangeland: n = 19 summer sites , 10 fall sites; scrub/sandsage: n = 8 summer sites, 6 fall sites; fallow crop fields: n = 6 summer sites, 0 fall sites; CRP grasses: n = 3 summer sites, 2 fall

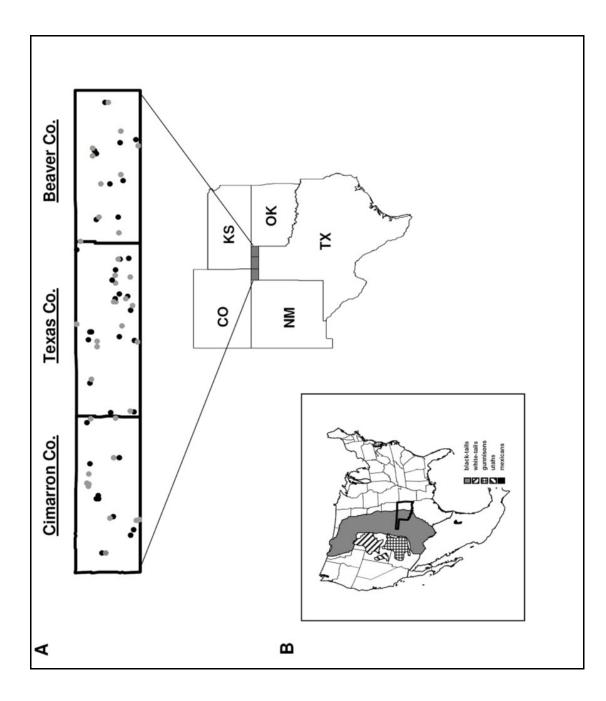
sites).

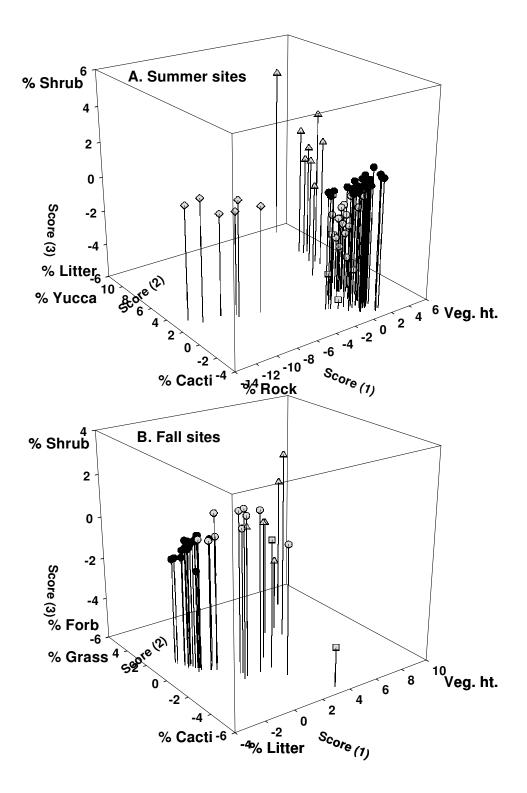
- Fig. 4 Mean richness of avian species during summer and fall (1997, 1998, and 1999 combined) on A) prairie dog towns and paired sites (for all species and only those of conservation concern; n = 36 sites for each treatment in summer, 18 sites for each treatment in fall) and B) five macrohabitats of the Oklahoma Panhandle (prairie dog towns: n = 36 summer sites, 18 fall sites; open rangeland: n = 19 summer sites , 10 fall sites; scrub/sandsage: n = 8 summer sites, 6 fall sites; fallow crop fields: n = 6 summer sites, 0 fall sites; CRP grasses: n = 3 summer sites, 2 fall sites). Bars represent mean + 1 SE (\* p < 0.05, based on paired t-tests; bars with different letters are significantly different at the 0.05 level based on two-sample t-tests).</li>
- Fig. 5 Plot of discriminant function factor scores for avian communities at 72 sites in the Oklahoma Panhandle during summers of 1997, 1998, and 1999. Sites are subdivided into five macrohabitat types (prairie dog towns, open range, scrub/sandsage, CRP, and fallow crop field) and scores reflect relative density of avian species at each site (between groups F-value<sub>13,58</sub> = 6.328, p < 0.001; see Table 2). Explanation of symbols: prairie dog towns; open rangeland; ▲ scrub/sandsage; CRP grasses; ◆ fallow crop fields. Species codes: Buow, Burrowing Owl; Grsp, Grasshopper Sparrow; Hola, Horned Lark; Labu, Lark Bunting; Lasp, Lark Sparrow; Modo, Mourning Dove; Nobo, Northern Bobwhite; Weki, Western Kingbird.</li>

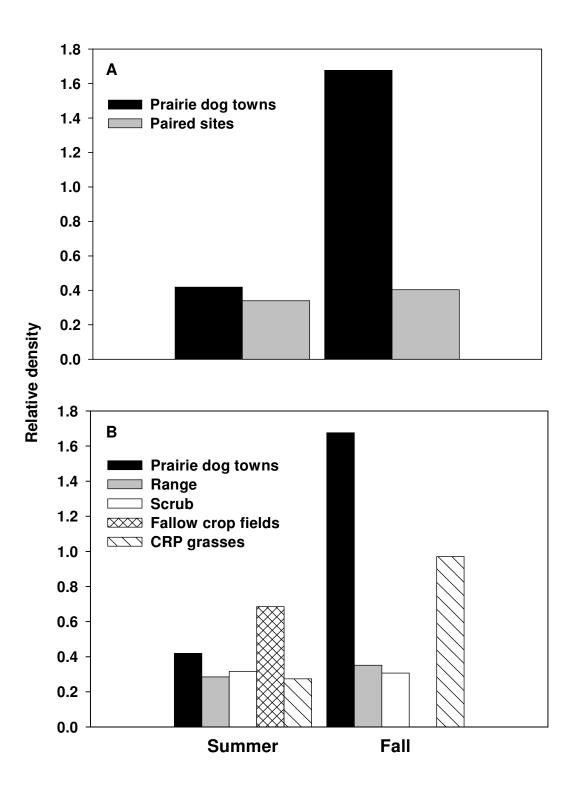
- Fig. 6 Differences in assemblages of avian communities on 36 prairie dog towns and 36 paired sites in the Oklahoma Panhandle during summer and fall of 1997, 1998, and 1999, combined. Ordinations were based on correspondence analysis using presence/absence data and including only those species occurring on at least 5 sites. Summer paired sites are a combination of 4 paired habitat types (open rangeland, scrub/sandsage, fallow crop field, and CRP grasses). Fall paired sites do not include fallow crop fields. Species plot closest to macrohabitats in which they occurred most often. Macrohabitats plot closest to other macrohabitats with similar avian communities. Seasonal turnover in the regional species pool is reflected by the positioning of summer and fall sites on opposite sides of the plot. The location of each species or macrohabitat in ordination space corresponds to the center of each species or macrohabitat name.
- Fig. 7 Differences in assemblages of avian communities on 5 macrohabitats in the Oklahoma Panhandle during summers of 1997, 1998, and 1999, combined. Ordinations were based on correspondence analysis using presence/absence data and including only those species occurring on at least 5 sites. Species plot closest to macrohabitats in which they occurred most often. Macrohabitats plot closest to other macrohabitats with similar avian communities. Prairie dog towns were most similar to fallow crop fields relative to their avian communities while open rangeland, scrub/sandsage, and CRP grasses were more similar to each other than any were to prairie dog towns or fallow crop fields. The location of each species or macrohabitat in ordination space corresponds to the center of each species or

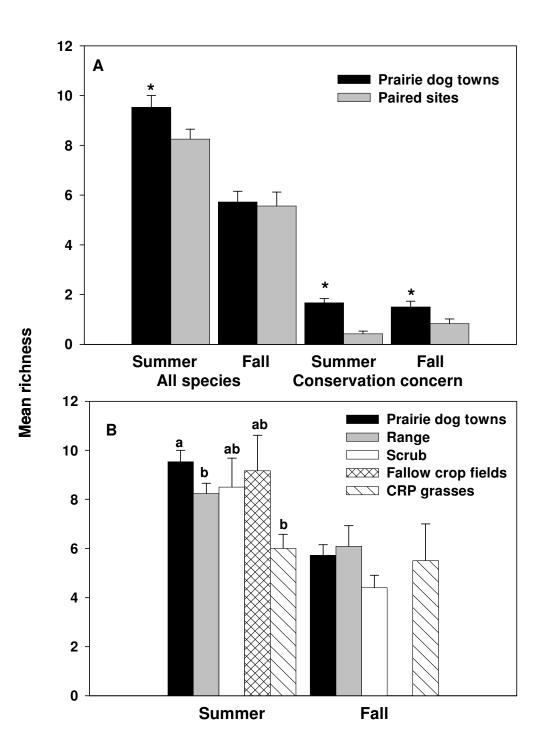
macrohabitat name.

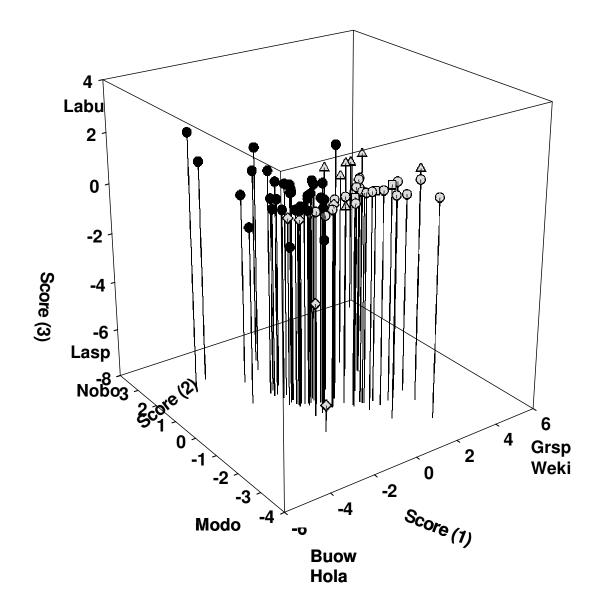
Fig. 8 Differences in assemblages of avian species on 4 macrohabitats in the Oklahoma Panhandle during falls of 1997, 1998, and 1999. Ordinations were based on correspondence analysis using presence/absence data and including only those species occurring on at least 5 sites. Species plot closest to macrohabitats in which they occurred most often. Macrohabitats plot closest to other macrohabitats with similar avian communities. Note the raptor complex clustered around prairie dog towns. The location of each species or macrohabitat in











Grasshopper Sparrow Mourning Dove --Lark Bunting-----Lark Spárrow----warks @ Western Kingbird Common Nighthawk Brown-headed Cowbird Dickcissel Turkey Vulture Barn Swallow tailed Upland Sandpiper Flycatcher Red-tailed Hawk Northern Mockingbird Killdeer Swainson's Hawk Summer Paired Bobwhite Sites Cassin's Sparrow Summer Prairie Dog Towns Bullock's Oriole Northern Flicker Red-winged Blackbird Burrowing Owl Ring-necked Pheasant Meadowlarks Scaled Quail Long-billed Curlew Horned Lark Loggerhead Shrike American Kestrel Ferruginous Hawk Prairie Falcon Northern Harrier **Fall Paired Sites** American Pipit White-crowned Sparrow Rough-legged Hawk Fall Prairie Dog Towns Golden Eagle

Bullock's Oriole Cassin's Sparrow Scrub Northern Bobwhite **CRP** Grasses **Ring-necked Pheasant** Northern Mockingbird Range **Common Nighthawk** Red-winged Blackbird Grasshopper Sparrow Meadowlarks Mourning Dove Red-tailed Hawk Killdeer Swainson's Hawk Killdeer American Kestrel Western Kingbird Lark Spårrow Brown-headed Cowbird Eastern Kingbird Lark Bunting Scissor-tailed Flycatcher Turkey Vulture Loggerhead Shrike Dickcissel Upland Sandpiper Fallow Field Horned Lark ..... Prairie Dog Towns Long-billed Curlew Scaled Quail Burrowing Owl Northern Flicker

Scrub Loggerhead Shrike Rough-legged Hawk American Pipit White-crowned Sparrow Meadowlarks Range **CRP** Grasses Longspurs Horned Lark American Kestrel Eagle Eerruginous Hawk **Prairie Dog Towns** Northern Harrier **Prairie Falcon** Golden Eagle

**Appendix 1**. Code written in *Resampling Stats* (Resampling Stats., Inc., 1997) for comparison of relative densities of individual species on and off prairie dog towns. Bold statements are program code, non-bold statements are comments.

'PROGRAM WRITTEN IN RESAMPLING STATS BY M. V. LOMOLINO AND G. A. SMITH

 'THIS PROGRAM TESTS THE HYPOTHESIS THAT OBSERVATIONS AT ONE SET OF SITES, THAT IS FOR ONE TREATMENT (PDTs)
 'DIFFERS SIGNIFCANTLY FROM OBSERVATIONS AT SITES PAIRED WITH EACH OF THE TREATMENT SITES (PAIRs)

'DATA IS PASTED BETWEEN THE BRACKETS BELOW FOR THE TREATMENT (PDT) SITES, AND THEN FOR THE PAIRED SITES

THE PROGRAM FIRST CALCULATES THE OBSERVED DIFFERENCES AND SUM OF DIFFERENCES BETWEEN EACH PAIRING AND THEN CALCULATES THE OBSERVED NUMBER OF TIMES OBSERVATIONS WERE HIGHER ON A PDT SITE VERSUS ITS PAIRED SITE

'THE PROGRAM THEN POOLS THE DATA INTO ONE LARGE VECTOR, SHUFFLES THE OBSERVATION SO THAT OBSERVATIONS AT TREATMENT SITES ARE MIXED WITH THOSE AT PAIRED SITES, AND THEN SELECTS ONE HALF OF THESE ELEMENTS AND PAIRS THEM UP WITH THE REMAINING HALF OF THE ELEMENTS

'THE PROGRAM THEN CALCULATES THE SAME PARAMETERS (DIFFERENCES, SUM OF DIFFERENCES AND NUMBER TIMES VALUES IN THE FIRST SET OF SHUFFLED OBSERVATIONS EXCEED THOSE OF THE RANDOM PAIRS) AND COMPARES THESE PARAMETERS FOR THE RANDOMIZED (SHUFFLED) DATA TO THOSE FOR THE OBSERVED DATA WHERE TREATMENT EFFECTS WERE PRESERVED.

THE PROGRAM REPEATS THESE ROUTINES AND CALCULATES THE NUMBER OF ITERATIONS WHERE THE SUM OF DIFFERENCES WERE HIGHER, THE SAME OR LOWER THAN THE OBSERVED SUM OF DIFFERENCES

THE PROGRAM ALSO COUNTS THE NUMBER OF ITERATIONS WHERE THE FREQUENCY OF RANDOM PAIRINGS WITH HIGHER LEVELS ON PAIRED VERSUS TREATMENT SITES EXCEED THE OBSERVED FREQUENCY OF PAIRINGS WITH HIGHER LEVELS ON THE PAIRED VERSUS TREATMENT (PDT) SITES

'P-VALUES CAN THEN BE CALCULATED AS THE PROPORTION OF ITERATIONS WITH RESULTS MORE EXTREME THAN THOSE FOR THE OBSERVED (UNSHUFFLED) DATA

'PASTE DATA BETWEEN BRACKETS BELOW

NUMBERS () PDT NUMBERS () PAIR

**CONCAT PDT PAIR OPOOL** 

DATA 0 LESSPOS DATA 0 MOREPOS DATA 0 SAMEPOS DATA 0 GTINRAND DATA 0 LTINRAND DATA 0 EQINRAND DATA 0 MOREPDTS DATA 0 SAMEPDTS DATA 0 LESSPDTS

# ' RUN ANALYSES ON ACTUAL, UNSHUFFLED DATA, THEN SCORE THE RESULTS TO BE USED IN COMPARISONS

COUNT PDT >=0 NUMPAIRS ADD NUMPAIRS 1 NUMPLUS1 MULTIPLY NUMPAIRS 2 NUMELEMS

TAKE OPOOL 1,NUMPAIRS D TAKE OPOOL NUMPLUS1,NUMELEMS E

SUBTRACT D E F

SUM F OSUMDIFF SCORE OSUMDIFF OBSDIFF

COUNT F < 0 PDTLESS SCORE PDTLESS OPDTLESS

# COUNT F = 0 PDTSAME SCORE PDTSAME OPDTSAME

# COUNT F > 0 PDTMORE SCORE PDTMORE OPDTMORE

'NOW PRINT THE RESULTS FOR THE UNSHUFFLED DATA, INCLUDING THE NUMBER OF TIMES OR PAIRS WITH HIGHER VALUES ON THE TREATMENT (PDT) SITES = OPDTMORE, LOWER VALUES ON THE TREATMENT SITES = OPDTLESS OR THE SAME VALUE ON THE TWO TYPES OF SITES = OPDTSAME

'ALSO PRINT THE SUM OF THE DIFFERENCES BETWEEN TREATMENT AND PAIRED SITES FOR THE OBSERVED DATA = OBSDIFF

## PRINT OPDTMORE OPDTLESS OPDTSAME OBSDIFF

' HERE IS WHERE YOU CAN CHANGE THE NUMBER OF ITERATIONS

## **REPEAT 10000**

' NOW LET US POOL THE OBSERVATIONS INTO ONE VECTOR AND SHUFFLE IT SO THAT LATER PAIRINGS WILL BE AT RANDOM WITH RESPECT TO THE ORIGINAL TREATMENT (PDTS VERSUS PAIRS)

CONCAT PDT PAIR POOL SHUFFLE POOL RANDPOOL

CLEAR PDTLESS CLEAR PDTMORE CLEAR PDTSAME CLEAR SUMDIFF CLEAR D CLEAR E CLEAR F

' NOW LET US TAKE THE FIRST HALF OF THIS RANDOM VECTOR AND PAIR THOSE ELEMENTS WITH THE SECOND HALF

## TAKE RANDPOOL 1,NUMPAIRS D TAKE RANDPOOL NUMPLUS1,NUMELEMS E

' FIND THE DIFFERENCE BETWEEN VALUES FOR EACH OF THE RANDOM

PAIRINGS AND STORE THEM IN F

## SUBTRACT D E F

' CALCULATE THE SUM OF THE DIFFERENCES

#### **SUM F SUMMDIFF**

' COUNT THE NUMBER OF TIMES VALUES FROM THE FIRST RANDOMIZED VECTOR WERE > OR < OR = THOSE FROM THE SECOND

> IF SUMMDIFF > OBSDIFF ADD GTINRAND 1 GTINRAND END

IF SUMMDIFF < OBSDIFF ADD LTINRAND 1 LTINRAND END

IF SUMMDIFF = OBSDIFF ADD EQINRAND 1 EQINRAND END

'NOW COUNT NUMBER OF TIMES DENSITY HIGHER FOR ELEMENTS IN THE FIRST VECTOR (PDTS)

## **COUNT F > 0 PDTMORE**

' NOW COUNT THE NUMBER OF TIMES RANDOM ROUTINES HAD MORE, =, FEWER POSITIVES THAN OBSERVED PAIRINGS

> IF PDTMORE > OPDTMORE ADD MOREPOS 1 MOREPOS END

> IF PDTMORE = OPDTMORE ADD SAMEPOS 1 SAMEPOS END

IF PDTMORE < OPDTMORE ADD LESSPOS 1 LESSPOS END 'END THE REPEAT STATEMENT, LOOP

#### END

' PRINT THE RELEVANT RESULTS,

- 'NUMBER OF TIMES SUM DIFFERENCE GREATER IN RANDOM VERSUS OBSERVED VECTORS
- 'NUMBER OF TIMES SUM DIFFERENCE IN RANDOMIZED DATA EQUALED THAT OF OBSERVED DATA

'NUMBER OF TIMES SUM DIFFERENCE LESS IN RANDOM VERSUS OBSERVED VECTORS

## PRINT GTINRAND LTINRAND EQINRAND

PRINT THE REMAINING RESULTS BASED ON HOW MANY PAIRINGS HAD HIGHER VALUES IN THE FIRST VERSUS 2ND VECTOR HERE WILL PRINT NUMBER OF ITERATIONS WHERE RANDOM RUNS PRODUCED MORE PAIRINGS WITH HIGH VALUES IN THE FIRST RANDOMIZED VECTOR = MOREPOS, WITH THE SAME NUMBER OF PAIRINGS WITH HIGH ... = SAMEPOS AND WITH FEWER PAIRINGS WITH HIGH VALUES IN THE FIRST VERSUS SECOND VECTOR = LESSPOS

#### PRINT MOREPOS LESSPOS SAMEPOS

'CALCULATE P-VALUES AS THE PROPORTION OF ITERATIONS WITH RESULTS MORE EXTREME THAN THOSE FOR THE OBSERVED (UNSHUFFLED) DATA

'PRINT THE PROPORTIONS

DIVIDE GTINRAND 10000 PROPGT DIVIDE LTINRAND 10000 PROPLT DIVIDE EQINRAND 10000 PROPEQ DIVIDE MOREPOS 10000 PROPMORE DIVIDE LESSPOS 10000 PROPLESS DIVIDE SAMEPOS 10000 PROPSAME

#### PRINT PROPGT PROPLT PROPEQ PROPMORE PROPLESS PROPSAME

ADD GTINRAND EQINRAND GTEQRAND

DIVIDE GTEQRAND 10000 PROPGTEQ ADD LTINRAND EQINRAND LTEQRAND DIVIDE LTEQRAND 10000 PROPLTEQ ADD MOREPOS SAMEPOS MORESAME DIVIDE MORESAME 10000 PMORESAM ADD LESSPOS SAMEPOS LESSSAME DIVIDE LESSSAME 10000 PLESSSAM

PRINT PROPGTEQ PROPLTEQ PMORESAM PLESSSAM

sies given at the ounty, and	Bald Eagle	1	!	-		!		1			-	1	1
1 1999. Species given were recorded at the Site code, county, and	American Tree Sparrow	1	-		1	1		1	1	!	-	-	
1998, and th an "X" v t the site. 3	American Pipit			-							1	;	1
d fall 1997, Species wi recorded a	American Kestrel			1					Х		1	1	1
summer and at the site. ies was not	American Goldfinch	1	1	1							1	1	1
idle during sect counts tes the spec n.	American Crow	1	1					1	1		1	-	
oma Panhar ng line trans I line indica is also give	American Avocet		1	1	1	1	1	1	1	1	1	X	1
pendix 2. Avian species detected in the Oklahoma Panhandle during summer and fall 1997, 1998, and 1999. Species given a relative density measure were recorded during line transect counts at the site. Species with an "X" were recorded at the site incidental to the formal counts. A dashed line indicates the species was not recorded at the site. Site code, county, an macrohabitat to which each site was assigned is also given.	Macrohabitat	P-dog	Range	P-dog	Range	P-dog	Range	P-dog	Range	P-dog	Range	P-dog	Scrub
ss detected sure were 1 ormal cour	County	Beaver	Beaver	Beaver	Beaver	Beaver	Beaver	Texas	Texas	Texas	Texas	Texas	Texas
vian specie ensity mea tal to the fa at to which	Site	S97-01	S97-02	S97-03	S97-04	S97-05	897-06	C0-76S	S97-08	897-09	S97-10	S97-11	S97-12
Appendix 2. Avian species detected a relative density measure were r site incidental to the formal cour macrohabitat to which each site	Season / Year	Summer 1997											

Common Nighthawk	1	1	Х	X	X	0.017	X	X	Х	X	1	-
Common Grackle		!	1	1	1	1	1	1	1	1		
Cliff Swallow									1		1	1
Chihuahuan Raven												
Cassin's Sparrow				0.056	ł	ł	ł	ł	0.083	ł	1	1
Burrowing Owl	X		Х		0.069		0.056		0.398		0.190	
Bullock's Oriole	-											;
Brown-headed Cowbird					0.017							
Blue-winged Teal					0.017	1					!	1
Blue Grosbeak			!	!	!	!	!	1	1	1		!
Black-billed Magpie			!	!	!	!	!	1	1	1	X	Х
Barn Swallow	X	Х		Х	X	Х					X	

Cruck Direc Harry		!	!	!	!	1	!	!	!		!	!
Great Blue Heron	i	i	i	i	i	i	i	i	i	i	i	i
Grasshopper Sparrow	0.082	1.336	0.234	1.175	0.091	0.715		0.169	0.194	2.406		0.957
Golden Eagle		1	:	!	!			1	:		!	:
Field Sparrow			!	-	!	1		!	!	1	!	!
Ferruginous Hawk			!	-	!	1		!	!	1	!	!
Evening Grosbeak					-	!		:		-	-	
European Starling		:	:	:	1	!		!	:	:	1	:
Eastern Wood-Pewee			1		1	1		1	1	1	1	1
Eastern Kingbird		X	Х						1	1		1
Dickcissel		-	1		Х	X	1		1	1	Х	1
Dark-eyed Junco		-	1		1		1		1	1	1	1
Curve-billed Thrasher		:	:	:				1	:	1		1

Meadowlark	0.543	0.396	0.800	1.381	0.189	0.453	0.451	0.348	0.528	0.417	0.033	0.205
Longspur						1	1	1	1	1	1	
Long-billed Curlew			1			1	1		1	1	1	
Loggerhead Shrike			1		1		1				1	
Lesser Prairie-Chicken		1	1	1	1	1	-		1			1
Lark Sparrow	1.059	!	0.014	0.217	0.358	0.224	0.014	0.168	0.659	1	-	!
Lark Bunting		-	1	1	1	-	-		-			!
Killdeer	0.232	ł	ł	ł	0.555	0.017	0.028	1	1	1	0.138	
House Sparrow		-	1	1	1	1	-		1	-		
Horned Lark	2.027	0.020	0.144	!	0.486	0.086	1.617	1.209	1.337	0.908	0.416	!
Harris's Sparrow	-						1			1	1	
Great-tailed Grackle		1	!	1	!	1	1	1	1	1	1	

Prairie Falcon	-	1			1	-				-		ł
Pine Siskin			:		;	:	1					!
Orchard Oriole			-	1	-	-	-	1	1	-		!
Northern Rough-winged Swallo			-	1	-	-	1	-	:	X		1
Northern Mockingbird	1	-	-			-				-		1
Northern Harrier		-	1	1		1	:	!	:	-	!	
Northern Flicker	0.020	-	0.356	1	Х	1	:	!	:	-	!	
Northern Bobwhite		0.133	-	1	-	-	1	-	:	-		1
Mourning Dove	0.041	0.186	X	0.123	1	0.086	0.069	0.014	0.028	0.083		0.033
Mountain Plover			!		1	!					-	
Mississippi Kite		!	-	1	X	-	1	!	!	-	!	
Merlin			1		1	1	1					

Song Sparrow							1	!		1		
Short-eared Owl	ł	-						;			1	;
Scissor-tailed Flycatcher	1		0.089		0.017	1			1			1
Scaled Quail		-		-				:			1	
Say's Phoebe			-			-	1		1	1	1	
<b>Rufous-crowned Sparrow</b>		1		1							1	1
Rough-legged Hawk	i	1	:			:	:	:	!	:	:	
Rock Dove		-	1			1	1	-		1	-	!
<b>Ring-necked Pheasant</b>			1				!	!	1	!	:	
<b>Red-winged Blackbird</b>						0.017	1					Х
<b>Red-tailed Hawk</b>	ł	X	1	1			1		X	1		1
Red-headed Woodpecker	1		X		1	1			1			-

White-crowned Sparrow				1					1			
Western Kingbird	X		0.126	Х	Х	0.017						
Upland Sandpiper								1				
Turkey Vulture	1	X	X					1				
Swainson's Hawk	-		X					X				
Spotted Towhee			1	-	1				ļ		ł	1

		1	1	1		-	-			-	1			-	1		-	-	-	-				-		1
		1				1					-				1										!	
	!	1			1		1		!	1	-	-	1		1	1	1			1		!	:			1
Х	1		-			-	!	!	!	Х		-	1	-			0.014	-	-	!	!	!	-	!		
1	1	1	1	1	1	-	1			-	-	1	1		1	1	1	-		1			-			-
1	1	:	-				1					:	1	:	:	Х	-		:	1			;	1		
1	1	1			1	1					-	1			1	1	1	1						1	1	
P-dog	CRP	P-dog	Range	P-dog	Range	P-dog	Range	P-dog	Range	P-dog	Range	P-dog	Range	P-dog	CRP	P-dog	Range	P-dog	Scrub	P-dog	Range	P-dog	Ag	P-dog	Range	P-dog
Texas	Texas	Texas	Texas	Cimarron	Cimarron	Cimarron	Cimarron	Cimarron	Cimarron	Texas																
S97-13	S97-14	S97-15	S97-16	S97-17	S97-18	S97-19	S97-20	S97-21	S97-22	S97-23	S97-24	S98-01	S98-02	S98-03	S98-04	S98-05	S98-06	S98-07	S98-08	S98-09	S98-10	S98-11	S98-12	S98-13	S98-14	S98-15
												Summer 1998														

	1		0.012	1	-	!		ł	Х	ł	1	!		1	1		Х	1	1	X	Х		1	1	0.019	X
-	1				-	-	1		!		!	-			!	ł	1	1	:	-	1		1	1	-	
				;	1	1														1						
				-	1							!		1						1						
		-		-	0.033	-	-		-	1	-		0.038		0.015	-	0.376	-	0.673	0.013	0.300	-	-		0.111	-
0.619		0.262	1	1.330		0.024		0.014	-	0.038	-	0.051		0.273		0.069	-	0.317			-	0.438	X	0.482		0.143
	1	1	-	1	1	1	X	1	1		1		X	1	1			1		-	1	1		1	X	1
												1														
1	1	1		-	-	X	-	0.278	-	1.669	-							!	0.106	-		-	1			1
		1				X		0.278		1.669		1		-					0.106							
						X		0.278		1.669			X						0.106							

				:			:			:	l			:								ł		:		
0.042	0.617	0.095	1.130		1.899	0.077			0.688		0.013	1	0.679		1.244	1	-	0.015	0.282	0.149	0.509	0.351	0.154		0.074	0.238
-	1	1	1	ł	1	X	!		1	1	1		-	ł	-	!	!	1	1			1	-	!	-	-
		1				1		1		-			0.013		1		-		1	1	1	1	1		!	1
	-	-	1	1	-	X	1	X	-	1		1		1		ł		1	1			1		1	1	
	!	-				!		1	!	:	1				1	-	!		1			1			1	1
				-				1						-						0.013					1	1
	-	1	ļ	:	-		:		-	:		-		:		1	1	-	1			1		ł	1	
!		1	ł			!		1							1	ł		ł	ł	1	1	ł	1		0.019	1
	0.021	!	1	!		-	-	1	!			1		!	-	!	!	!	!	1		-	1		-	1
	!	-	1			-	1		!	1		1	-		-		!		!	1	1	!	1	1		!
	-	1	1	ł			1		-	Х	0.181	-		ł		ļ		1	1	-				ł		-

0.421	0.021	0.512	0.095	0.501	0.200	0.194	0.012	-	0.303		0.239	0.058	0.256	0.320	0.181	0.111		0.106	0.167	0.149	0.269	0.895	0.067	0.333	0.663	0.429
	:	1								1	-	1	!		:		1		1	1		1	1	1	1	
1		0.012	1	1		X	Х	1			1	0.068		Х		Х										1
	1	1		-	-	X			-	1	-	1	-		1	-	ł	-	1	1	-	1	ł	1	1	-
	1	1		-								1	-		-		1		1	1		1	1	1	1	
0.042			;	0.083		;	;	;	;				1			0.014	0.028		X	0.922	0.013	0.017		0.815	0.694	0.048
			0.254		0.535	X	0.024				1.040															
1		-		0.083	-	-	-	0.014	-	Х	!	0.119				-	ł	0.015	X	0.580	-	!	ł	X	!	0.024
		ł		ł	-	-			-	ł		1	1	-	-	-	ł	-	1	1	-	1	ł	1	1	
0.585		1.297	0.183	2.125	0.580	5.684	0.342	3.240	0.555	4.042	0.410	2.136		1.043	-	2.125	0.056	0.982	-	0.482	0.035	1.143	3.472	0.590	-	1.054
		1		:					:	:		!					1		:	:		:	1	-	:	1
1	1	ł		ł	-	-		-	!	ł	!	1					1		ł	ł		ł	ł		ł	

				ł		;			-			-				-	ł		-		-		ł			
		}		:			1	-		-	1	-	!		1	-	}			-	-	1	1	}	1	-
	1	!	-		-			-			1	1	1		!		1	-	-			1		1	X	-
						1	ł		1	1		1		1						1						
						1			1			1				1	X				1					
X		X		1		1			:	-		1				:				-	:					
				!		:	1	-	-			1	1		1				:							!
	1	1	-	1	-	1	1	1		-		1	1		-		1	1	-	Х		1		1	1	-
0.136		0.131	0.024		0.068	-	0.156		-	0.013	0.051	-		0.091	0.091	-	0.328	0.015		0.231	0.103	0.430	-	0.148	0.019	ļ
ł									:	:		1				Х				:	;		1			
						1			:	1		1				1	1			1	1		1			
1	1	1	-	1	-	1	1	1		-		1	1		-		1	1	-	-		1		1	1	-

			-		1		ł														ł					
	0.021	1	!	!	!	-	1	1	-		-	-	1		:	-	1	-	1		-	-		-		1
		1				-		1						;	;					1				X	:	
1	1	-		1		X	1	1	1	1	1	1	ł	X		1	1	-	1	1	1	1	1			
	1	1	0.012	1		-	1	1	1		0.013		ł	-	-	X	ł	1	1	ł	1	1		-		1
		1	1	1			1	1	-		0.013	1	!	-	1		1	-	1	1		-			-	1
		1	1	1			1	1	1		1	1	1		1		1	1	1	1		1	1		-	1
		ł	-	ł	:		ł	ł	ł	:				-	ł		ł			ł	ł	ł	:		-	
	Х		1	1		1	1	1	1			1		1	0.015		1	1	1		X	1			1	1
	1	-	-	1	-	!	1	1	1	1	1	-				1	1	-	1	-		1	1	-	-	1
		1	-	X		1				-				1	1									X	-	
		1	-	1	1	-	1	1	1	1	1	1	ļ		1		1	-	1			1				1

		ł		ł		ł	ļ	ł	ł	ł			ł		ł			ł	ļ	ł	ł	ł	ł	ł		
Х				0.033		1		1	-	X	0.026	-	0.051		1		0.028			1	X		1		X	
-	1			1	1	Х	Х	1	1	Х	0.181				1					1		1				-
	-	1	-		-		-	Х		-	!	1	1	:		X	X	-	!	Х	1	-			!	X
				-	-				Х	-	1	!	1	!	Х		-	1		X	1	:	X	X	ļ	-
ł					1				1		0.026			:	-				!			1				

			-		-		:	-							:		:	-		1				-		
	-	1				1	!			1	;			1	!		!	1				1		1	1	
-		1	-	1	-		1	-		1		1	1	1	1		1	-	!	!		1		-		-
-		-					-		Х		-	-	1		-		-	-	!	1	-			-		-
		-	1	1	1		-				-	!	-		-	-	-	-	!	1	-		1	-		1
!		X	X		X		1	-			-	1	1		1		1	1	!	!	-		-	1		-
	;	1				1	1	-	1	1	;			:	1	1	1	1				:		1	1	
Scrub	P-dog	Ag	P-dog	Range	P-dog	Scrub	P-dog	Ag	P-dog	Ag	P-dog	Range	P-dog	Scrub	P-dog	Range	P-dog	Range	P-dog	Ag	P-dog	Scrub	P-dog	Scrub	P-dog	Scrub
Texas	Texas	Texas	Beaver	Beaver	Beaver	Beaver	Beaver	Beaver	Texas	Texas	Texas	Texas	Texas	Beaver	Cimarron	Cimarron	Cimarron	Cimarron	Texas	Cimarron	Beaver	Beaver	Beaver	Beaver	Beaver	Beaver
S98-16		S98-18	S98-19	S98-20		S98-22	S98-23	S98-24	S99-01	S99-02		S99-04	S99-05				60-66S		S99-11		S99-13	S99-14	S99-15	S99-16	S99-17	S99-18
									Summer 1999																	

X	Х	1		0.136	X	X						0.019			1			X			X	Х		X		
!			-	:				1	1	1		-	0.722	-			-		1	1						
-	-			:	Х			-	Х		-	1			-	1	1	1	!	1	1	-		1		
!		ł		!			-	1		!	1	1			ł	!	1	-	ł		!		-		ł	
				!	-	0.375	1		1	:		0.274		0.476	1	0.374	Х	0.088			1	0.091	1	0.026	:	0.076
1	0.465	1	0.146	1	X	-	0.048	1		1	0.093	1	0.063	1	0.014	-	0.480	-	0.278	1	0.015	1	0.815	1	0.015	
-			1				-			1		0.373	-	-		0.014	!		1						!	
	-				1	-	X	X	X	-	-	1	!	1		0.118	0.133	-	ł		0.100	0.015				1.160
				!					X															-		
-						-		1		-					!			-				-			-	1
0.024								1							1											

1						0.021	1			1						ł											
	0.037		0.115	1.053			0.095	!	2990	C00.0	Х		1.277	0.136	0.558	1	!	1		0.315	0.019	1	0.706	0.335	2.902	0.236	1.354
				-				1		1		-	!	-		1		-	1	!	1	-		1			1
						Х	1						1										0.030				0.041
	-	1		-	-	-	-	-		1		1	1	-	1	ļ	-	1	1	!	1		-	1		1	
		-	-	!			1	-		1	-	-	-	1	1		-	-	-	-	-		-	1			
						1	1	-		1																	
	-	1	-		-	-	-	0.024		1			!		1	1		1	!		1			ļ	-		
X		X	1		0.093	1	1				1	ł	-			!	X	1		-	-					X	
	1		1			1	1	-		1	1									0.204					1	1	
			1			1	1	-		1	1															1	
	1						1	1			-	ł	1		ł		ł								ł		

1.243	0.241	0.111	0.811	0.415	1.039	0.683	0.238	0.024	0 750	0.021	0.259	0.516	0.559	0.417	0.161	0.153	0.250	0.483	0.481	0.130	6.613	0.519	1.802	0.410	0.470	0.703
		:		!		:	:	-								:	:			:		!				-
-											-	!			0.014	-	-	1		-	1		1			1
0.155	!	!	1	1	!	1	X	-					-	!	1		!	1		-	1	1	0.051	!	-	-
	-	-		1		-	-	1						-		-	-	-		-	-	1				-
0.155	0.153		1		Х	-		0.071	070	0.682	0.074	0.730	0.136	0.302	0.014	0.244	0.017	Х			1.216	0.514	0.205	0.026	0.227	0.535
	:	:	1		:	1	:	-		0.264				:	1	1	1	-	0.037	1	-		1	:		1
	0.050	0.019	0.541		0.874		X	X	6640	0.198	0.019		1	1	Х		0.335	Х		0.019	7.254		0.205	1	0.061	1
	-	1	-		1		1	1			-		0.021	-	1		1	1			1		1	1		1
	0.962	X	0.021	0.203	0.977	:	2.189	1	*	6.604	1.270		0.021	-	1.547	0.014	1.082	0.293	0.253	2.519	2.333	0.069	0.176	1	0.607	0.099
	1	1	-	!	1	1	1	-					-	1	-	1	1	-	-	1	-	:	-	1		
	1		1					ł	1				0.021	1	1		1		1			1	1		-	

			!	1	ł		1				-	-		ł	1		1	-	-	1	1	1	1	-	!	
	1	-	-	1					1	-				1							1	1				-
		1	;		-		:	-	-		:	:	:	1	:	:	:	-		1			1			-
				ł	-	-	!	ļ		1	!		!	-		!	!	-	-	-	ł	ł	-	-	-	-
0.655		1	1	1	1	-	1	0.024	 X		1	1	1	1	1	1	Х	0.017		1	1	1	1	1	1	0.041
1	-		-	1			-	1	-	-				1			-			-	1	1	-			-
		1		1	1	-	1	1		1	1	1	1	-	1	1	1	1	1	1	0.015	!	1	1	0.045	1
0.426	-	1	-	1			1	1		-	-	1	1	0.142	1	1	1	-		:	1	0.061	0.051	0.051		0.030
0.387	0.369	0.074	Х	0.057	0.136	0.112	0.095	0.228	0.164	5.552	0.074	0.019	0.021	0.021	0.042	0.613	0.331	0.169	X	0.204	-	0.362	0.333	0.159	-	0.061
1		1	1	-				1			:							:	!			1			:	-
1	Х	1			1	1	1					1	1		1	1	1	1	-	1			1	1	-	
						1						1			1											-

	1	1			1	ł	ļ		-	-	-		ļ		ł	ļ	ł									ļ
	!		!					-		;			!							!	!	!	!	!	;	ļ
0.148	0.037			1		1		0.024	0.021	X		!	-	Х	1	1	1	1	1							1
	0.019								-	4.275	0.019		1							1		1				
							ł		-		-															
									-													1			1	
1	1		1	1						1	-	1	1			1			1	1	1	1	1	1	-	1
	-	-	-	-	-	1	1	-			!	-	X		1	1	1		1	-	-	1	1	-	-	
	!	0.037	1	1	1	1		1		-		-	-	0.104	1	1	1	1	1	1	1	1	-	1	-	1
1	1	0.074	1	1						1	-		1					1	0.074	1	1	-	1	1	-	
	:	-			X		!	-		X			X	-						1					-	
							!	X	X	<b>t</b>		0.019	1					ł				1	1		-	1

	ł							ł	ł	ļ			ł	ł		ł	ł		ł	ł	ł	ł		ļ	ł	
0.666	×	X			X		X	1	0.021			0.107		0.021		0.266	X	0.017		-			0.026	1	Х	1
1		X		Х	X	X	0.024	1				1		1			;			1		1	X			
X	X				X	!	-				X	1			Х	-	Х	!		ł		X			-	X
1	Х	1	-		0.021	1		1	1	X	Х	1		1	1	1	1	ł	1		Х	1			0.143	
			1			1			1		1	ł							1	-				-	ł	1

1	-							1		X			-		-	1			-	-			-		1
:		;	1	;		1		1	;	;	;	1	0.243	;	:			!		;		;	0.196		1
		1	1	1	1	1	1	0.028	0.076	1	0.646	1	0.012	11.082	0.076		1	1	Х		1	1		1	1
!	-			0.017		Х	Х	!		X		!	-		1	X	1	1	X	-		X	0.090		1
		1	-	;				-	1	1	1	1		;	1		1		Х		-	1		-	-
-	1	1	-	-	-		!	:	1	1		:	1	-	1	!		1	1	1	1	1	1	1	1
		1							1			1			1						1	1		1	
P-dog	CRP	P-dog	Ag	P-dog	Range	P-dog	Range	P-dog	Range	P-dog	Scrub	P-dog	Range	P-dog	Range	P-dog	Range	P-dog	Range	P-dog	CRP	P-dog	Range	P-dog	Scrub
Cimarron	Cimarron	Texas	Texas	Texas	Texas	Texas	Texas	Texas	Texas	Texas	Texas	Cimarron	Cimarron	Cimarron	Cimarron	Cimarron	Cimarron	Texas	Texas						
S99-19	S99-20	S99-21	S99-22	S99-23	S99-24	F97-01	F97-02	F97-03	F97-04	F97-05	F97-06	F97-07	F97-08	F97-09	F97-10	F97-11	F97-12	F98-01	F98-02	F98-03	F98-04	F98-05	F98-06	F98-07	F98-08
						Fall 1997												Fall 1998							

1	Х	X	!	1	X				1	-	1	1			1	-	1	:	-			1	-		
	-		;	!	}		ł	!			1					:			1		}			-	}
		1	1					1		1				-		1	1		1					1	
-	1	1	ł		-	1		-	1	-	1	!	-	Х	X	1	X	-	1	1	1	1			1
			1	-	1	1	ł	-				ł			ł	1				ł	ł	ł	1	-	
0.292	1	0.167		0.100	-	X	!	:			}		1	0.014	!	1	1	-	1	1			1	-	1
-	1	-	1		-		-		1	-	1		-			-	1	-	-	1		1	-		!
1	ł		ł		1		1		ł	-	ł	ļ	ł		ł	1	1		1	ļ		-	1		!
			1	-	}	1	ł	1						-	ł	1			1	1	ł	ł		1	
		1	1	1				1		1						;			:					-	
	1	1	1			1	-		1	X	1							-	-				-		!
				1				1	1		1		-	-		1			1					1	

	ł	-		ł		1				-		!		-			-	1				ł		-	-
0.118	1.823	1.890	0.083	0.133	1.005		1	1	1	-	!				-	!	1	!	!	1	1				1
1	1	:	!			Х		1		-	1			:	!	X		1		1		1	1	!	
		1				1		ł		1	0.138				1	ł			1	ł			ł	1	
		1		1		X	Х	0.028		0.033					Х			0.125	X	X		Х		1	
		1																					X		
	-	1	-				1	!	1	1	!			:		1	1	!		!	1	-	!	-	1
	ł	!		ł		1		ļ		-	ł	1		-			1	ł				ł		1	1
1	1	0.028	0.083	1	1			1		1	1		1		-			1		1		1	1	1	1
		1	-			1	1		1			1		-	1	1	1		-	1		-		-	1
	1	1		1	1	X			1	1			1	1	1		1	-	Х	1	1	1		-	1
-		-	-			1		1	-		1	1	0.012	-		1	-	-		1	-		1	-	-

0.597	0.153	3.554	0.167	2.569	0.133		0 118	0.167	0.130	0.326	1.609				X	X		0.013	0.115	3.147	0.184	0.014	1.345	0.061	0.212
	-	1			-	×	; ;	1	;	0.815	-	Х		4.664	1	X	0.167	0.374	2.972	0.866	0.223	0.580	0.132	1.339	1.709
	1	1			1			1	ł	1	-		1	1	1	1	-	1		1	!	1			
!		1		0.033		1		0.056				-	1		1	ļ				1	ļ	1	0.014		!
	1	1	-		1				}			-	-		1	1	1	1	1	1		1	-	1	!
		X	2.646	0.108		ł					1						1		1					1	
	X		1	0.333		ł			ł		1	1	1				1		1		1		1	1	1
!	1	0.056	1.606		ļ	1					!			ł	ł	ł	ł	X	1	1	ł	ł	-	-	
			0.264	1							-														
0.983	0.138	0.028	0.934	1.339	0.017	1 466	1 749	0.608	0.020	3.842		0.119	Х	21.372	0.118	1.369	6.138	1.124	0.532	6.590	0.143	2.490	0.118	5.501	0.769
				1							X														
				1		1																			

		1		1	-				1		-				X	X				X	X				1
-	1		-	1		1	-	1	1	-	-	:	1			1	-	-	:		-	1	0.113	-	1
1					1			!		1	1				1										
	ł	1		ł	1	1	1		1		1	-	1	1	1	ł	1		-	-	ł	1	ł	-	1
	ł	1		ł	1	1	1		1		1	-	1	1	1	ł	1		-	-	ł	1	ł	-	1
1	1			1	1	1	!	1	X	-	1	1	1	1	1	X	1	X	1	!	X	-	X	-	
1					1			1		1	1				1										
		-			-				1	-	1		1		1	-					1		1		
	0.028	0.056	0.285	0.100	0.017	1	!			1	1	1	X	1	-		1		0.168	ł		1	ł	1	
		-			-	1			1	:	1		!		:	!									
1	!	-	1	!	-	1	-	1	1	-	1	1	1		1	1	-		!	-	1	1		-	1
-	1	1	-	1	-		X	1	1			-	1			1		-	-	X	1	ł	-		

				1	-					ł											1		0.014	1	1
	1		!	-			-	-	1	1		-	1	1		1	1	1	1	1	1	-		1	1
-			0.076		1												6.138					Х	-		
-	1		1	!	-		-	-	1	1	1	-	1	1	ļ	-	1	1	1	1				1	-
	1	!		-	-		-	-	1	1	!	-	1	1	1	-	1	1	1	1	1	-		1	-
	ł	i	:	;	!	1	!	!	1	ł	!	;	!	1	ł	;	:	ı	ı	ļ	!		!	45	1
	I	ł	i	I	i	i	i	i	i	1	i	i	i	i	I	1	i	1	1	ł	1	1	i	0.0	'
																								Ū	
1		1			1		1	-	1	!		-	1	1	1		-	!	1	1		1	-		
			X		1	1					0.294						1		Х						
			0.113 X			-					0.294								X				0.637		

				X		1		-			X	1	0.506	1	0.234		
	1								1								
0.014 0.014 0.111 0.028 0.050 0.033	1					-	}		1	1	1	1	-				1
×	1								1				-				1
	1																1
			1			1			1		1				1	1	-

			-					X						-	1
0.087		;			1	;					1	;	1		
			1		0.099	1		1	0.026	1	1	1	1	0.014	
				-	-	-	1		:	:	X	0.019	1	-	
1		!			-	!	ł	-	-	-	-	!	-	!	ł
			1	Х	1	1	1	1	1	1	1	1	1	1	
1	-		1	-				1		1				-	
P-dog	Range	P-dog	Scrub	P-dog	Scrub	P-dog	Scrub	P-dog	Scrub	P-dog	Range	P-dog	Range	P-dog	CRP
Texas	Texas	Beaver	Beaver	Beaver	Beaver	Beaver	Beaver	Beaver	Beaver	Texas	Texas	Texas	Texas	Cimarron	Cimarron
F98-09	F98-10	F98-11	F98-12	F99-01	F99-02	F99-03	F99-04	F99-05	F99-06	F99-07	F99-08	F99-09	F99-10	F99-11	F99-12
				Fall 1999											

	1														
	1	ł	-		ł	ļ	ļ	ļ	ļ	ł	ļ	ļ	1	ł	
ł		ł	1	ł		ł	ł	ł	ł	ł	ł	ł		ł	
	-				1									X	
1					1								-		
1		1	1	1	1	1	1	1	1	1	1	1	-	1	1
1		ł	1	ł		ł	ł	ł	ł	ł	ł	ł		1	
	-				1										
	-	1			1						!				
}			-	ł		ł	ł	ł	ł	ł		ł		ł	ł

	1	1					1		1		1				-	1
	1	1	1		1	1	1	1	1	-	1		!	-		1
			1	11	X	1	X	1	1	1		-		1	-	
1	ł	1			-				-	1	ł	-		1	-	
0.013	0.013	0.021	1	11	X	1	X	1	X		X	Х		1	1	
	1	1	-		1			1	-	-		-		1	1	
	1	-	1		1	1	1	1		-				-		
1		}					1		1	1		-		1	1	
			1			1	ł	!		ł				1		
		-	1					1	1	-			-	-		
		1							1			1			1	
	1				-		1		1	1		-	-	-	1	1

0.128 0.157  0.021	0.076 0.350 0.170 0.106 0.308 0.128 0.152 0.387 0.152 0.387 0.165 0.465	0.471
0.083 0.155 	X  0.270 0.045 0.377  0.100 0.473 0.473 0.181 0.074 11.928	4.040
		1
×	0.015 X   0.051   X	
	0.062	
		1
		1
0.743 0.363 2.042 	0.318 0.246 1.722 0.015 4.101  1.967 0.017 0.017 0.759 	CIC.0
		-
		1

	1	-				X		1		1			!	1	1
	-	1	-		-	1	1	1	1	1	1	1	1	1	1
-		1		ł			1	1	1	}		}			
-															
	1		-	!			-	1	1	1	1	1	!	1	1
0.013	X	X					1							1	
			-	X	-		-			1		1		1	
1	1			ł	ł		1	ł		1				1	
				-											
		1	-		-		-		1	1	1		1		
				1					1	1	1		1		

-		1	0.021		-	1	1	ł	1	-	-	-	1	1	1
1	1	1	-	1	-	1	-		!	-	-	-	1	1	1
		1		1		:			1				:		
1	1	1		1		1	1	!	1		1		1	-	
1	1	-		1	-	1	-	ł	1	-	-	-	1	1	1
1			-	1		1	1		1		1				
Х	X			1			X	1	X		1	!	-		
ļ															
•	ł				-	!	1		1				1	1	1
-	1	!		1	-	!			0.051	-			-	!	-
			-				1		0.051					1	

1.825	Х															
1															1	
-		-	-	1	-	1	1	1	!	1	1	1	1	1		
1		;														
-		-		1	1	1	1	-	ł	-	1	1	-	1		
1							-							1		

# BIOGEOGRAPHY AND LANDSCAPE ECOLOGY OF AVIAN SPECIES ON BLACK-TAILED PRAIRIE DOG (*CYNOMYS LUDOVICIANUS*) TOWNS

Gregory A. Smith<sup>1,3</sup> and Mark V. Lomolino<sup>2</sup>

<sup>1</sup>Department of Zoology and Oklahoma Biological Survey, University of Oklahoma,

Norman, Oklahoma 73019 USA

 <sup>2</sup>Department of Environmental and Forest Biology, State University of New York College of Environmental Science and Forestry, Syracuse, New York 13210 USA
 <sup>3</sup>Present address of GAS: Department of Biology, University of Akron, Akron, OH 44325-3908 USA

Running head: Biogeography and landscape ecology of prairie dog towns Formatted for *Diversity and Distributions: A Journal of Conservation Biogeography* 

## ABSTRACT

In this study, we considered black-trailed prairie dog towns as islands and tested traditional biogeographic predictions for avian richness on "islands" of varying size and isolation. We also evaluated local habitat characteristics of prairie dog towns and characteristics of the habitat matrix surrounding prairie dog towns for their influence on avian richness and abundance. We conducted variable distance line transect counts for birds on 36 prairie dog towns during summer and fall of 1997, 1998, and 1999 in the Oklahoma Panhandle. We quantified local habitat characteristics of each focal town. To assess landscape variables, we used a Geographic Information System (GIS) to characterize the landscape within 10 km of each town. Pairwise correlations were used to compare richness to local and landscape variables, while Canonical Correspondence Analysis was used to investigate and visualize how distributions of birds varied along geographic gradients, and with local and landscape-level environmental variables.

Our surveys totaled 4,992 individual observations for 36 avian species on prairie dog towns ranging from 9.0 to 211.0 ha. Species richness was not correlated with area or isolation of prairie dog towns. Richness, however, was significantly correlated with percent cover of forbs on prairie dog towns and with area of scrub habitat surrounding a prairie dog town during summer. During fall, richness was significantly correlated with area of non-native grass habitat surrounding a focal dog town. Finally, there was a strong geographic gradient of richness, with the number of bird species on prairie dog towns increasing significantly from west to east.

These results are contrary to traditional island biogeography theory. However,

they are consistent with recent reevaluations suggesting that small islands are strongly influenced by characteristics of the local habitat and adjacent landscape. Networks of reserves for prairie dogs and their associated species should include complexes of towns of various sizes and of varying distances from one another. Management should also include optimizing the local and intervening habitats for avian diversity and for particular species of conservation concern.

# Keywords

Birds, black-tailed prairie dog, conservation, *Cynomys ludovicianus*, fragmentation, island biogeography, landscape ecology, Oklahoma.

# **INTRODUCTION**

Habitat reduction and fragmentation of native ecosystems remains one of the greatest threats to biological diversity. A broad variety of ecosystems suffer from downsizing and fragmentation (World Conservation Monitoring Centre, 1992; Meffee & Carroll, 1997) and the Great Plains are no exception. Tallgrass prairie now occupies less than 5% of its historic extent (Steinauer & Collins, 1996), and in the mixed and shortgrass plains, black-tailed prairie dog (*Cynomys ludovicianus*) towns have been reduced to less than 3% of their historic coverage (Knowles, 1998; Miller & Cully, 2001).

Prairie dog towns have been prominent features of the Great Plains landscape since the late Pleistocene (Goodwin, 1995). Over time, numerous native species of plants and animals became associated with the expansive and predictable resources afforded by prairie dog towns. The result is that prairie dog towns were, and still continue to be inhabited by distinct assemblages of plants and animals, and that prairie dogs may well represent ecosystem engineers and keystone species (Miller et al., 1994; Stapp, 1998; Barko et al., 1999; Kotliar, 2000; Kretzer & Cully, 2001; see Chapter 2). However, the prairie dog ecosystem persists today only as downsized and scattered towns within a matrix of anthropogenic habitats (Graber et al., 1998; Knowles, 1998; Miller et al., 2000; Lomolino et al. 2001; Lomolino & Smith, 2001).

Predicting the effects of habitat fragmentation and homogenization, or the effects of mitigation of such impacts, is important for conservation and management efforts and attempts to do so have relied on the tenets of the equilibrium theory of island biogeography and its various corollaries (MacArthur & Wilson, 1963, 1967; Brown, 1971; Diamond, 1975; Wilson & Willis, 1975; Brown & Kodric-Brown, 1977; Harris, 1984; Shafer, 1990). The relevance of the island paradigm for anthropogenically fragmented ecosystems depends heavily on three assumptions: (1) the characteristics of insular habitats do not vary significantly among islands, (2) the intervening habitat is inhospitable and homogeneous across the regional landscape, and (3) the islands are large enough to support populations of the focal species and to render differences among islands and stochastic extinction forces irrelevant. In other words, as islands become smaller and more fragmented, diversity of native communities is less likely to be driven by extinction/immigration dynamics and more likely to be driven by extrinsic factors such as local and landscape-level characteristics (Rosenberg & Raphael, 1990; Murcia, 1995; Hawrot & Niemi, 1996; Lawrence & Bierregaard, 1997; Woodroffe & Ginsberg, 1998; Lomolino & Perault, 2000; Lomolino & Weiser, 2001). MacArthur & Wilson (1967)

referred to the lack of significant species-area relationships on small islands, as "small island effects."

Previous studies of vertebrates inhabiting true islands, or archipelagoes of naturally and anthropogenically fragmented forests revealed that species richness and composition of these communities may be strongly influenced by, not just area and isolation, but by local habitat characteristics of the fragments, and by differences in the intervening waters or habitats separating the focal ecosystems (Lomolino, 1994; Songer et al., 1997; Davis et al., 1988; Lomolino et al., 1989; Lomolino & Perault, 2000; Perault & Lomolino, 2000; Lomolino et al., 2001; see also Rosenberg & Raphael, 1990; Donovan et al., 1997; Aberg et al., 1995; Murcia, 1995; Hawrot & Niemi, 1996; Lawrence & Bierregaard, 1997; Woodroffe & Ginsberg, 1998; Fox & Fox, 2000).

The purpose of this study is to test the hypothesis that archipelagoes of prairie dog towns function as traditional insular communities. Specifically, we test the following predictions for birds inhabiting black-tailed prairie dog towns in the Oklahoma Panhandle: (1) species richness of birds should increase with town area, but decrease with town isolation; (2) species richness of birds should not be significantly correlated with local habitat characteristics or with characteristics of the adjacent landscape. Given this size of towns in our system, "small island effects" might be apparent. If so, the predictions given above would be reversed and we would not expect species richness to be correlated with area and isolation, but would expect correlations with local and landscape-level variables. Analyses of these patterns in community structure should provide some key insights for conserving native avian species associated with prairie dog towns.

## METHODS

## Study area

All field work was conducted in the Oklahoma Panhandle, which constitutes a transition zone from mixed grass prairies in the east to shortgrass prairies in the west. The Panhandle is a three county area covering 14,737 km<sup>2</sup> surrounded by the body of the state of Oklahoma, Kansas, Colorado, New Mexico, and Texas. Historically, much of this area was shortgrass plains dominated by buffalo grass (Buchloe dactyloides) and blue grama (Bouteloua gracilis) (Blair and Hubbell, 1938; Sims and Risser, 2000) along with dense concentrations of sand sage (Artemisia filifolia) in the east. Over the past two centuries, agricultural development and cattle ranching have expanded westward (see Ramankutty and Foley, 1999) across the region leaving some remnants of native prairie, fragmented prairie dog towns, and riparian corridors sparsely distributed amongst large parcels of cropland. Rocky mesas are a prominent feature of the extreme western portion of the panhandle. Precipitation and elevation gradients are noticeable as one moves from east to west in the Panhandle. Mean annual precipitation falls from approximately 60 cm in the east to 40 cm in the far west. Elevation rises from approximately 730 m in the east to 1440 m in the west. The highest point in the state of Oklahoma is found in the northwestern corner of the Panhandle on top of Black Mesa, standing 1515.8 m.

## Local survey methods

Avian surveys were conducted during summer and fall of 1997, 1998, and 1999. Summer

surveys were done between mid-May and early August, while fall surveys were conducted from mid-November to mid-December. Prairie dog towns were located from previous roadside surveys conducted across the panhandle region of Oklahoma (Lomolino and Smith, 2001) as well as from information from land owners and Game Wardens. Permission was obtained for every site used. During each summer we conducted avian surveys at 12 prairie dog towns resulting in 36 total dog towns over the three years combined. During each fall, we repeated surveys at half of these sites giving six prairie dog towns per fall, and 18 towns total during fall surveys. Therefore, we conducted 54 survey sessions on prairie dog towns (36 summer, 18 fall) combining all sites, years, and seasons. Prairie dog towns ranged in sized from 9.0 to 211.0 ha.

Avian surveys were conducted as variable distance line transects, using modifications of Emlen's (1971, 1977) methods (Bibby *et al.*, 1992). A transect was established on each prairie dog town with a minimum length of 300 m and a maximum length of 700 m. Birds were recorded within band widths of 10 m, 25 m, 50 m, 100 m, 150 m, and 150+ m from the center line. Each transect was walked four times, twice in the morning within 2-3 hours of sunrise and twice in the evening within 2-3 hours of sunset (216 total bird counts were performed, amassing over 110 hours of surveys). All counts were conducted by a single observer (GAS) using 10x25 binoculars, a 15x-60x spotting scope, data sheets, and a field guide. Transects were walked slowly with occasional stops such that each count lasted 30-45 min. Individual birds were recorded by sight and call to species within a specific band width from the center line. The observer was allowed to move away from the center line but the position of the individual bird was always recorded as distance from the center line and not distance from the observer. Avian densities were calculated using the program DISTANCE with the half-normal cosine detection function and all data truncated to include only observations within 150 m of the center line (Thomas *et al.*, 1998). For these analyses all observations from the four counts were combined and transect length was multiplied by four. This was done in order to reduce problems of duplicating counts of individuals, but renders our results as relative densities instead of absolute densities.

Habitat measurements were taken as point counts along each transect. Regardless of transect length, 20 stops were established along the transect. Counting the initial starting point, each transect had 21 stops. At each stop, a 10 m rope with a knot at 1 m intervals was laid perpendicular to the transect to the left and the right. Therefore, habitat measurements were taken across a 20 m line perpendicular to the center line of the transect. The center point was only counted once so at each stop there were 21 measurement points giving 441 points (21 stops x 21 points at each stop) per transect. At each point, vegetation height was recorded as <10 cm, 11-25 cm, 26-50 cm, 51-75 cm, 76-100 cm, and >100 cm. Vegetation type was also recorded at each point as grass, forb, soil, litter, cacti, yucca, cow, shrub/woody, rock, and other. For each site, vegetation was recorded as the percentage of the 441 total points within each category listed above. Along the vegetation transect, we also counted the number of burrows and noted whether they were active (currently being used by prairie dogs).

## **GIS and Statistical Analyses**

To characterize the landscape adjacent to each town, we first used a Geographic

Information System (ArcView 3.3; ESRI, 2000) to create a 10-km buffer around each of the 36 towns we studied (this buffer approximates the maximum dispersal distance reported for this species; see Knowles, 1985). We then measured the coverage of seven dominant landcover types based on a modification of 1990 GAP imagery (Scott *et al.*, 1993). Landcover variables included deciduous forest, young agricultural crops, active agricultural crops, native grasses (warm season, C4), scrub (including some native grasses), non-native grasses (cool season, C3), and prairie dog towns (excluding the focal town). These landcover types are distinctly visible on Landsat Thematic Mapper images (Price et al., 1999). We calculated relative coverage of each landcover type as a percentage of the entire 10-km buffer that it occupied. We also recorded geographical coordinates (as meters easting and northing) of each of the 36 focal towns from the GIS imagery.

We used SYSTAT (version 11) and SigmaStat (version 3.1) (Systat Software, Inc. 2004) for all non-ordination analyses as well as XLSTAT-Pro (version 2007) for ordinations (Addinsoft, 2007). Correlations between avian richness and abundance and local and landscape variables were performed with simple, pairwise Pearson Product Moment Correlation analysis or Spearman Rank Order Correlation, depending on the normality of the variables (tested with Kolmogorov-Smirnov normality tests).

We used canonical correspondence analysis (CCA) to investigate and visualize how distributions of birds varied along geographic gradients, and with local and landscape-level environmental variables. CCA is a unimodal, direct gradients ordination method used to visualize and evaluate the relationships between species and environmental data. It constructs linear combinations of environmental variables along which species distributions are maximally separated. For summer birds, we restricted our CCA to only those species that occurred in at least four of the 36 prairie dog towns studied, leaving 12 species in the analyses (Table 1). Because fall diversity was lower, in order to increase the number of species used in the CCA, we included some species that were recorded incidental to the standardized point counts. To do this, we added 0.01 to the density values for all birds that were sighted on a prairie dog town. This increased the number of birds available for fall analyses from three to eight (Table 1).

#### RESULTS

## **General results**

Thirty-six prairie dog towns were surveyed across the three county Panhandle area. Town size ranged from 9.0 to 211.0 ha and increased significantly east to west ( $R_p = 0.487$ , P = 0.002; Fig. 1) but not south to north ( $R_p = 0.244$ , P = 0.151). Thirty-six species of birds were detected on prairie dog towns during our surveys (29 during summer and 13 during fall). Mean richness of dog towns during summer was 9.5 bird species per town (range = 5 to 16). This number fell to 5.7 birds per town during fall (range = 2 to 9). Across all seasons, there were 4,992 individual observations (2,817 observations during summer and 2,175 observations during fall). Typical of these grassland communities, horned larks (*Eremophila alpestris*) and meadowlarks (eastern and western combined, *Sturnella* spp.) accounted for 66.1% of all summer detections, while horned larks alone accounted for 68.0% of fall detections (Kantrud and Kologiski, 1982; Knopf, 1996). None of the

species used in our analyses exhibited significant differences in relative density across years (see Chapter 2), thus we combined seasonal data across years. We conducted separate analyses of summer and fall surveys.

## **Richness as a function of biogeographic variables**

During summer, species richness of birds was not significantly correlated with town area  $(R_p = -0.064, P = 0.709; Fig. 2)$  or isolation  $(R_s = -0.252, P = 0.139; Fig. 3)$ . Species-area regression using the power model (log(S) vs. log(A)) also produced non-significant results (F = 0.598, P = 0.445). There was, however, a significant geographic trend in avian species richness across the Panhandle. Richness increased significantly from west to east ( $R_p = -0.473, P = 0.004; Fig. 4$ ). There was no significant northing trend ( $R_p = -0.124, P = 0.470; Fig. 4$ ). Results from fall surveys were similar, yielding no significant correlations between richness and town area ( $R_p = -0.059, P = 0.817; Fig. 5$ ) or isolation ( $R_s = 0.417, P = 0.085; Fig. 6$ ). During fall, there were also no significant correlations with geographic variables: easting ( $R_p = -0.124, P = 0.623$ ), northing ( $R_p = 0.061, P = 0.809$ ).

#### **Richness as a function of local and landscape level variables**

During summer, avian richness on prairie dog towns was significantly correlated with only one local environmental variable. Richness increased significantly with % forb coverage on towns ( $R_p = 0.371$ , P = 0.026; Fig. 7). None of the remaining local environmental variables (vegetation height, vegetation type, or number or activity of prairie dog burrows) were significantly correlated with richness. Likewise, of all of the geographic and landscape variables tested, only one was significantly correlated with

avian richness. Richness increased significantly with area of scrub habitat within 10 km of the focal town ( $R_s = 0.367$ , P = 0.028; Fig. 7). During fall, none of the local characteristics we recorded at each town was significantly correlated with species richness. However, one landscape variable was negatively correlated with richness. Richness decreased significantly as the area covered by non-native grasses increased ( $R_p = -0.473$ , P = 0.046; Fig. 8).

# Geographic gradients in local habitat, land cover, and species distributions

Analyses of variation in species composition and environmental variables (local and landscape variation) among prairie dog towns are reported here only for summer surveys. Fall data showed no significant relationships among or between these variables. Canonical correspondence analyses indicated that 64.84% of the species-environmental variance was explained by the first two canonical axes (McCune & Grace, 2002). Permutation tests (1000 iterations) of species and environmental matrices yield a Pseudo-F of 1.658 (P = 0.002). The resulting ordination plot (Fig. 9) illustrates geographical gradients in landscape level variables, local habitat conditions, and species distributions across our study area. Several gradients emerge from this ordination. Along a strong north-westward gradient, size of prairie dog towns increased, the relative cover of grass on our sites increased, but relative cover of forbs decreased. Along this gradient, percent cover of non-native grasses surrounding the study sites increased while percent cover of native grasses and scrub decreased. Incidence of horned lark and brown-headed cowbird increased along this gradient while grasshopper sparrow, meadowlark, and mourning dove showed an opposite trend. There was no distinct gradient north to south. This

makes sense given that the panhandle is much longer (267.1 km) than it is wide (56.3 km).

In order to investigate relationships among habitat characteristics, landscape variables, and species without the influence of the strong geographic gradient, we partialled out the easting and northing variables and ran the analysis again. Without the geographic gradient, 56.70% of the species-environmental variance was explained by the first 2 canonical axes. Permutation tests (1000 iterations) of species and environmental matrices yield a Pseudo-F of 1.056 (P < 0.0001). The resulting ordination plot (Fig. 10) illustrates relationships between landscape level variables, local habitat conditions, and species distributions on our study sites. Here we can see two major gradients in the data. The first is a local habitat gradient, along a grass-forb axis. As grass cover increases on prairie dog towns, forb cover decreases. Horned larks once again show a strong trend toward sites with increased grass cover (and therefore decreased forb cover).

Meadowlark and grasshopper sparrow show higher incidence with increasing forbs. The second gradient is at the landscape level. This is an axis of increasing grass (native and non-native) and crops surrounding prairie dog towns on one end to increasing scrub and area of additional prairie dog towns on the other. Killdeer, brown-headed cowbird, and lark sparrow show higher abundance at prairie dog towns surrounded by increasing scrub and other towns, while scissor-tailed flycatcher, mourning dove, and burrowing owl show an affinity to towns surrounded by increasing amounts of grass and crop.

## DISCUSSION

The results of this study are not consistent with predictions based on traditional island biogeography theory. Avian richness was not significantly correlated with area (summer, Fig. 2; fall, Fig. 5) or isolation (summer, Fig. 3; fall, Fig. 6) of prairie dog towns. However, these observations were consistent with "small island effects" (Losos & Schluter, 2000; Crawley & Harral, 2001; Lomolino & Weiser, 2001). The general form of the species-area relationship may be sigmoidal, with richness remaining relatively low and varying independently of area on smaller islands (Lomolino, 2000a, b, c; Lomolino & Weiser, 2001; Lomolino, 2003). Therefore, the structure of native communities on small islands may be more strongly influenced by differences among local or landscape level factors than by simple measures of area and isolation. This was, in fact, true for our data. Avian richness was significantly correlated with a local habitat variable (percent coverage by forbs) and a landscape variable (area within 10 km of the focal town occupied by scrub habitat) for summer surveys (Fig. 7). Although local variables did not influence fall birds, one landscape variable was significantly correlated with richness (area within 10 km of the focal town occupied by non-native grass habitat) (Fig. 8). Further, the distribution of birds across the Panhandle was significantly linked to gradients of both local habitat characteristics and landscape variables (Fig. 9 and Fig. 10). These results are similar to our studies of nonvolant terrestrial vertebrates (Lomolino & Smith, 2003). This is interesting given that the increased vagility of birds can alter the way birds use the landscape compared to vertebrates that are less mobile (Schoener, 1976). This was not the case. In fact, birds responded more strongly to local and landscape variables than did

mammals, reptiles, or amphibians.

The results presented here provide some important insights for conservation of avian communities associated with prairie dog towns. As towns continue to become smaller and more isolated, "small-island effects" are likely to become much more prevalent and focusing simply on the towns themselves will not be an effective strategy for conservation of associated species. Effective conservation of avian communities on towns as small as those we studied will, therefore, require effective management of entire landscapes, and not just the limited archipelago of pristine systems. Yet, even the relatively small towns we studied should continue to serve as key habitats within the landscape, providing important resources for many species dependent on the resources of a prairie dog town.

Area and isolation of prairie dog towns should not be ignored in conservation strategies, however. Even though richness of birds was not significantly correlated with area or isolation for the towns we studied, other studies in this region have shown that, over time, large towns and more isolated towns were most likely to persist (Lomolino & Smith, 2001). While town size and isolation may be a poor predictor of current levels of richness for a range of relatively small towns, they are not irrelevant measures for conservation of these ecosystems and their associated communities. Large towns are more likely to buffer populations of prairie dogs and town associates against the vagaries of small population sizes, while more isolated towns can protect prairie dogs in the face of a plague (*Yersinia pestis*) (see Cully & Williams, 2001). Therefore, biogeographic characteristics of the towns themselves may be more important for prairie dogs, while local "island" habitat and landscape-level characteristics of the surrounding habitat matrix might be more relevant for other grassland species. As such, a mixed, adaptive, strategy for conserving prairie dog ecosystems should be the best approach. We recommend a network of native prairie reserves strategically located across the historic range of this species. The networks should be comprised of complexes of large towns, as well as large, but isolated towns. Large size and increased isolation are good predictors of town persistence in this area (Lomolino and Smith, 2001). Finally, significant geographic trends in avian richness (Fig. 4) can help prioritize complex building. The eastern portion of the Panhandle region is being rapidly altered for agricultural purposes. The prairie dog towns in this area are small and isolated (Fig. 1) but still maintain high avian diversity. Taken together, these results indicate that conservation of these native grassland ecosystems and their imperiled biota may rely heavily on our abilities to conserve and encourage the restoration of large complexes of towns, and to manage effectively the intervening matrix of natural and anthropogenic habitats.

#### ACKNOWLEDGMENTS

R. Channell, T. A. Franklin, E. Johnson, M. Le, J. Moodie, R. Ramirez, and D. Vu helped with field surveys. I. Butler, R. Channell, T. A. Franklin, D. Hough, E. Johnson, D. R.
Perault, and D. Vu provided assistance with various aspects of data entry and analysis.
We greatly appreciate M. Dickens and B. Hoagland for their help with the creation of the landscape coverage used in the GIS analyses. We thank D. Musick of the U.S. Forest Service and L. Green, M. Crocker, N. Erdman, and D. Watson of the Oklahoma

Department of Wildlife Conservation for providing access to federal and state lands and for assistance finding possible sites to survey. We sincerely appreciate the many private landowners that allowed us to conduct surveys on their property. We are grateful to the University of Oklahoma, Department of Zoology, and the Oklahoma Biological Survey for access to resources and vehicles. This research was funded by a National Science Foundation (NSF) grant (DEB-9622137), two Research Experience for Undergraduates (REU) supplements from NSF (DEB-9820439, and DEB-9942014), and two faculty enrichment grants from the College of Arts and Sciences of the University of Oklahoma to M. V. Lomolino, and a George Miksch Sutton Scholarship in Ornithology and grants from the Department of Zoology and Graduate Student Senate of the University of Oklahoma to G. A. Smith. This work was submitted by GAS in partial fulfillment of the requirements for a doctoral degree in the Department of Zoology at the University of Oklahoma.

#### REFERENCES

Aberg, J., G. Jansson, J. E. Swenson, and P. Angelstam. (1995) The effect of the matrix on the occurrence of hazel grouse (*Bonasa bonasia*) in isolated habitat fragments. *Oecologia*, **103**, 265–269.

Addinsoft (2007) XLSTAT-Pro (version 2007). Addinsoft USA, New York.

Agnew, W., D. W. Uresk, and R. M. Hansen. (1986) Flora and fauna associated with prairie dog colonies and adjacent ungrazed mixed grass prairie in western South Dakota. *Journal of Range Management*, **39**, 135–139.

- Barko, V. A., J. H. Shaw, and D. M. Leslie, Jr. (1999) Birds associated with black-tailed prairie dog colonies in southern shortgrass prairie. *Southwestern Naturalist*, 44, 484–489.
- Bibby, C. J., Burgess, N. D., & Hill, D. A. (1992) Bird census techniques. Academic Press, London
- Brown, J. H. (1971) Mountains on mountaintops: non-equilibrium insular biogeography. *American Naturalist*, **105**, 467–478.
- Brown, J. H., and A. Kodric-Brown. (1977) Turnover rates in insular biogeography: effect of immigration on extinction. *Ecology*, **58**, 445–449.
- Campbell, T. M., III, and T. W. Clark. (1981) Colony characteristics and vertebrate associates of white-tailed and black-tailed prairie dogs in Wyoming. *American Midland Naturalist*, **105**, 269–276.
- Ceballos, G., J. Pacheco, and R. List. (1999) Influence of prairie dogs (*Cynomys ludovicianus*) on habitat heterogeneity and mammalian diversity in Mexico.
   *Journal of Arid Environments*, 41, 161–172.
- Crawley, M. J., and J. E. Harral. (2001) Scale dependence in plant biodiversity. *Science*, **291**, 864–868.
- Cully, J. F., Jr. (1991) Response of raptors to reduction of a Gunnison's prairie dog population by plague. *American Midland Naturalist*, **125**, 140–149.
- Cully, J. F., Jr, and E. S. Williams. (2001) Interspecific comparisons of sylvatic plague in prairie dogs. *Journal of Mammalogy*, **82**, 894–905.
- Davis, R., C. Dunford, and M. V. Lomolino. (1988) Montane mammals of the American

southwest: the possible influence of post-Pleistocene colonization. *Journal of Biogeography*, **15**, 841–848.

- Diamond, J. M. (1975) The island dilemma: lessons of modern biogeographic studies for the design of natural reserves. *Biological Conservation*, **7**, 129–146.
- Donovan, T. M., P. W. Jones, E. M. Annand, and F. R. Thompson. (1997) Variation in local-scale edge effects: mechanisms and landscape context. *Ecology*, 78, 2064–2075.
- Emlen, J. T. (1971) Population densities of birds derived from transect counts. *Auk*, **88**, 323-342
- Emlen, J. T. (1977) Estimating breeding season bird densities from transect counts. *Auk*, **94**, 455-468
- ESRI. (2000) Arcview GIS 3.3. Environmental Systems Research Institute, Inc, Redlands, CA.
- Fox, B. J., and M. D. Fox. (2000) Factors determining mammals species richness on habitat islands and isolates: habitat diversity, disturbance, species interactions and guild assembly rules. *Global Ecology and Biogeography*, 9, 19–38.
- Goodwin, H. T. (1995) Pliocene-Pleistocene biogeographic history of prairie dogs, genus Cynomys (Sciuridae). *Journal of Mammalogy*, **76**, 100–122.
- Graber, K., T. France, and S. Miller. (1998) Petition for rule listing the black-tailed prairie dog (*Cynomys ludovicianus*) as threatened throughout its range. National Wildlife Federation, Boulder, CO.

Hanski, I. (1999) Metapopulation ecology. Oxford Series in Ecology and Evolution.

Oxford University Press, Oxford.

- Harris, L. D. (1984) The fragmented forest: island biogeography theory and the preservation of biotic diversity. The University of Chicago Press, Chicago.
- Hawrot, R. Y., and G. J. Niemi. (1996) Effects of edge-type and patch shape on avian communities in a mixed conifer-hardwood forest. *Auk*, **113**, 586–599.
- Kantrud, H. A. & Kologiski, R. L. (1982) Effects of soils and grazing on breeding birds of uncultivated upland grasslands of the northern Great Plains. Wildlife Research Report 15. U.S. Department of the Interior, Fish and Wildlife Service, Washington, D.C.
- Knopf, F. L. (1996) Prairie legacies Birds. In: Samson, F. B. & Knopf, F. L. (eds)*Prairie conservation*. Island Press, Washington, D.C., pp 135-148
- Knowles, C. J. (1998) Status of the black-tailed prairie dog. United States Fish and Wildlife Service, Pierre, South Dakota.
- Knowles, C. J. (1985) Observations on prairie dog dispersal in Montana. *Prairie Naturalist*, **17**, 33–40.
- Kotliar, N. B. (2000) Application of the new keystone-species concept to prairie dogs: how well does it work? *Conservation Biology*, 14, 1715–1721.
- Kretzer, J. E., and J. F. Cully, Jr. (2001) Effects of black-tailed prairie dogs on reptiles and amphibians in Kansas shortgrass prairie. *Southwestern Naturalist*, 46, 171–177.
- Laurance, W. F., and R. O. Bierregaard, eds. (1997) Tropical remnants: ecology, management, and conservation of fragmented communities. University of

Chicago Press, Chicago.

- Lomolino, M. V. (1994) Species richness patterns of mammals inhabiting nearshore archipelagoes: area, isolation, and immigration filters. *Journal of Mammalogy*, **75**, 39–49.
- Lomolino, M. V. (2000a) Ecology's most general, yet protean pattern: the species-area relationship. *Journal of Biogeography*, **27**, 17–26.
- Lomolino, M. V. (2000b) A call for a new paradigm of island biogeography. *Global Ecology and Biogeography*, **9**, 1–6.
- Lomolino, M. V. (2000c) A species-based theory of insular zoogeography. *Global Ecology and Biogeography*, **9**, 39–58.
- Lomolino, M. V. (2003) '... there are areas too small, and areas too large, to show clear diversity patterns ...' R. H. MacArthur (1972:191). *Journal of Biogeography*, 29, 555–557.
- Lomolino, M. V., J. H. Brown, and R. Davis. (1989) Island biogeography of montane forest mammals in the American Southwest. *Ecology*, **70**, 180–194.
- Lomolino, M. V., R. Channell, D. R. Perault, and G. A. Smith. (2001) Downsizing nature: anthropogenic dwarfing of species and ecosystems. Pages 223-243 *In* Biotic homogenization (J.L. Lockwood and M.L. McKinney, eds.).
  Kluwer/Plenum Press, New York, NY.
- Lomolino, M. V., and D. R. Perault. (2000) Assembly and disassembly of mammal communities in a fragmented temperate rain forest. *Ecology*, **81**, 1517–1532.

Lomolino, M. V., and G. A. Smith. (2001) Dynamic biogeography of prairie dog

(*Cynomys ludovicianus*) towns near the edge of their range. Journal of Mammalogy, **82**, 937–945.

- Lomolino, M. V., & Smith, G. A. (2003b) Prairie dog towns as islands: applications of island biogeography and landscape ecology for conserving nonvolant terrestrial vertebrates. *Global Ecology & Biogeography*, **12**, 275-286.
- Lomolino, M. V., and M. D. Weiser. (2001) Towards a more general species-area relationship: diversity on all islands, great and small. *Journal of Biogeography*, 28, 431–445.
- Losos, J. B., and D. Schluter. (2000) Analysis of an evolutionary species area relationship. *Nature*, **408**, 847–850.
- MacArthur, R. H., and E. O. Wilson. (1963) An equilibrium theory of insular zoogeography. *Evolution*, **17**, 373–387.
- MacArthur, R. H., and E. O. Wilson. (1967) The theory of island biogeography.Monographs in Population Biology. No. 1. Princeton University Press, Princeton, NJ.
- McCune, B., & Grace, J. B. (2002) *Analysis of ecological communities*. MjM Software Design, Gleneden Beach, OR.
- Meffe, G. K., and C. R. Carroll, eds. (1997) Principles of conservation biology. Sinauer Associates, Inc, Sunderland, MA.
- Miller, B., G. Ceballos, and R. Reading. (1994) The prairie dog and biotic diversity. *Conservation Biology*, 8, 677–681.
- Miller, S. D., J. F. Cully, Jr. (2001) Conservation of black-tailed prairie dogs (Cynomys

ludovicianus). Journal of Mammalogy, 82, 889–893.

- Miller, B., R. Reading, J. Hoogland, T. Clark, G. Ceballos, R. List, S. Forrest, L. Hanebury, P. Manzano, J. Pacheco, and D. Uresk. (2000) The role of prairie dogs as a keystone species: response to Stapp. *Conservation Biology*, 14, 318–321.
- Murcia, C. (1995) Edge effects in fragmented forests: implications for conservation. *Trends in Ecology & Evolution*, **10**, 58–62.
- Perault, D. R., and M. V. Lomolino. (2000) Corridors and mammal community structure across a fragmented, old-growth forest landscape. *Ecological Monographs*, **70**, 401–422.
- Price, K.P., Guo, X. & Stiles, J.M. (1999) Optimal Landsat TM band combinations and vegetation indices for discrimination of six grassland types in eastern Kansas.
   PECORA 14 Land Satellite Information III. Denver, CO., pp. 347-357.
- Rosenberg, K. V., and M. G. Raphael. (1990) Effects of fragmentation on vertebrates in Douglas-fir forests. Pages 263-272 *In* Modeling habitat relationships of terrestrial vertebrates (J. Verner, M. L. Morrison, and C. T. Ralph, eds.). University of Wisconsin Press, Madison, WI.
- Schoener, T. W. (1976) The species-area relationship within archipelagoes: models and evidence from island birds. *Proceedings of the XVI International Ornithological Congress*, **6**, 629–642.
- Scott, M. J. et al. (1993) GAP analysis: a geographical approach to protection of biological diversity. Wildlife Monographs, 123, 1–41.

- Shafer, C. L. (1990) Nature reserves: island theory and conservation practice. Smithsonian Institution Press, Washington, D.C.
- Songer, M., Lomolino, M. V. & Perault, D. R. (1997) Habitat selection and niche dynamics of deermice (*Peromyscus oreas* and *P. maniculatus*) in a fragmented, old-growth forest landscape. *Journal of Mammalogy*, **78**, 1027–1039.
- Stapp, P. (1998) A reevaluation of the role of prairie dogs in Great Plains grasslands. Conservation Biology, 12, 1253–1259.
- Steinauer, E. M., and S. L. Collins. (1996) Prairie ecology the tallgrass prairie. Pages 39-52 In Prairie Conservation (F. B. Samson, and F. L. Knopf, eds. ). Island Press, Washington, D.C.
- Systat Software, Inc. (2004) SYSTAT (Version 11) and SigmaPlot (version 3.1). San Jose, CA.
- Thomas, L., Laake, J. L., Derry, J. F., Buckland, S. T., Borchers, D. L., Anderson, D. R., Burnham, K. P., Strindberg, S., Hedley, S. L., Burt, M. L., Marques, F. F. C., Pollard, J. H. & Fewster, R. M. (1998) *Distance 3.5*. Research Unit for Wildlife Population Assessment, University of St. Andrews, UK (Available: http://www.ruwpa.st-and.ac.uk/distance/)
- Wilson, E. O., and E. O. Willis. (1975) Applied biogeography. Pages 522-534 *In*Ecology and Evolution of Communities (M. L. Cody, and J. M. Diamond, eds. ).Belknap Press of Harvard University, Washington, D.C.
- Woodroffe, R., and J. R. Ginsberg. (1998) Edge effects and the extinction of populations inside protected areas. *Science*, 280, 2126–2129.

World Conservation Monitoring Centre. (1992) Global biodiversity: status of the Earth's living resources. Chapman & Hall, New York.

Table 1. Avian species included in canonical correspondence analyses. We provide the bird's four-letter identification code, common and Latin name, and indicate if the bird was included in the summer analyses, fall analyses, or both. All surveys were conducted on 36 different black-tailed prairie dog towns in the Oklahoma Panhandle during 1997, 1998, and 1999.

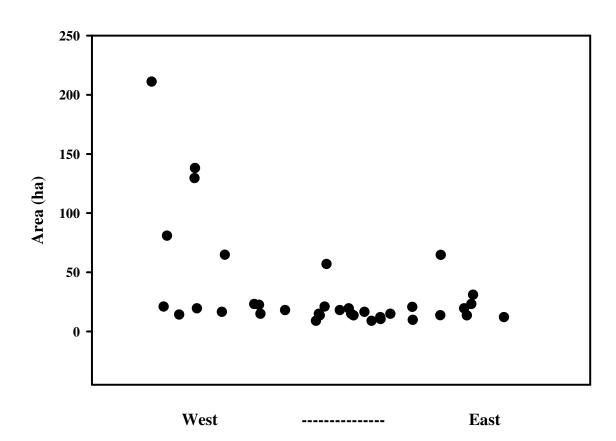
Identification Code	Species	Summer	Fall
Amke	American Kestrel (Falco sparverius)		Х
Bhco	Brown-headed Cowbird (Molothrus ater)	Х	
Buow	Burrowing Owl (Athene cunicularia)	Х	
Cclo	Chestnut-collared Longspur (Calcarius ornatus)		Х
Feha	Ferruginous Hawk (Buteo regalis)		Х
Goea	Golden Eagle (Aquila chrysaetos)		Х
Grsp	Grasshopper Sparrow (Ammodramus savannarum)	Х	
Hola	Horned Lark (Eremophila alpestris)	Х	Х
Kill	Killdeer (Charadrius vociferus)	Х	
Lalo	Lapland Longspur (Calcarius lapponicus)		Х
Lasp	Lark Sparrow (Chondestes grammacus)	Х	
Mead	Meadowlarks (Sturnella sp.)	Х	Х
Modo	Mourning Dove (Zenaida macroura)	Х	
Nofl	Northern Flicker (Colaptes auratus)	Х	
Noha	Northern Harrier (Circus cyaneus)		Х
Stfl	Scissor-tailed Flycatcher (Tyrannus forficatus)	Х	
Upsa	Upland Sandpiper (Bartramia longicauda)	Х	
Weki	Western Kingbird (Tyrannus verticalis)	Х	

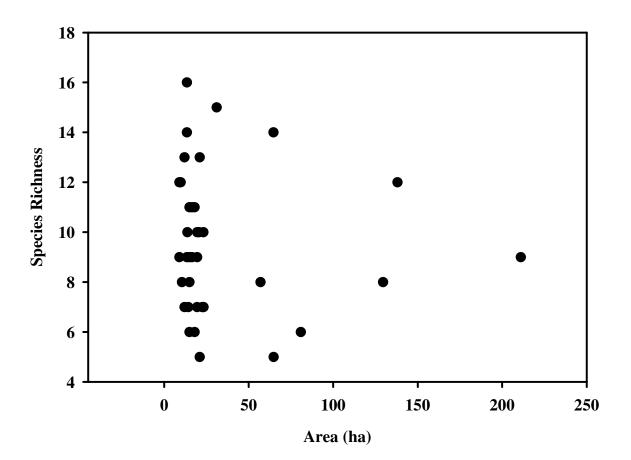
## **Figure Legends:**

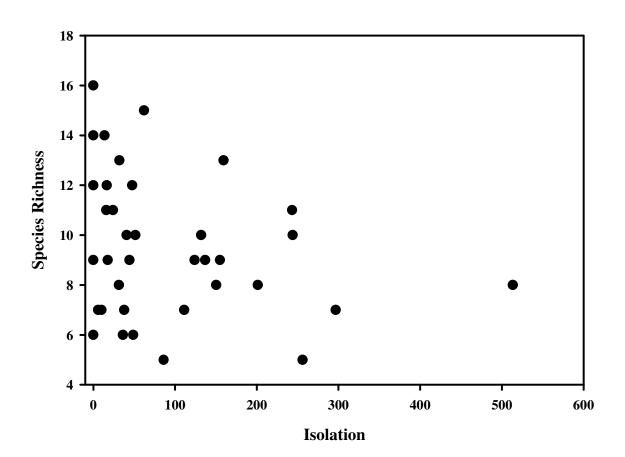
- Figure 1. Area of prairie dog towns surveyed as a function of easting. Town area decreases significantly from west to east ( $R_p=0.487$ , P=0.002).
- Figure 2. Species richness of birds during summer surveys as a function of size of blacktailed prairie dog towns in the Oklahoma Panhandle. This relationship is not significant ( $R_p$ =-0.064, P=0.709).
- Figure 3. Species richness of birds during summer surveys as a function of cover of other black-tailed prairie dog towns (an inverse measure of isolation) within 10 km of the focal town. This relationship is not significant ( $R_s$ =-0.252, P=0.139).
- Figure 4. Geographic trend in species richness for birds at black-tailed prairie dog towns in the Oklahoma Panhandle. Locations of each point approximates the location of that prairie dog town in real space. Richness increases significantly from west to east across the panhandle ( $R_p$ =-0.473, P=0.004). There was no significant northing trend ( $R_p$ =-0.124, P=0.470).
- Figure 5. Species richness of birds during fall surveys as a function of size of black-tailed prairie dog towns in the Oklahoma Panhandle. This relationship is not significant  $(R_p=-0.059, P=0.817).$
- Figure 6. Species richness of birds during fall surveys as a function of cover of other black-tailed prairie dog towns (an inverse measure of isolation) within 10 km of the focal town. This relationship is not significant ( $R_s$ =0.417, P=0.085).
- Figure 7. Species richness of birds during summer surveys as a function of a local environmental variable on prairie dog towns and a landscape variable around

prairie dog towns. Richness increases significantly with forb coverage on prairie dog towns (Rp=0.371, p=0.0263). Richness also increases significantly with area of scrub habitat within 10 km of the focal town ( $R_s$ =0.367, P=0.028).

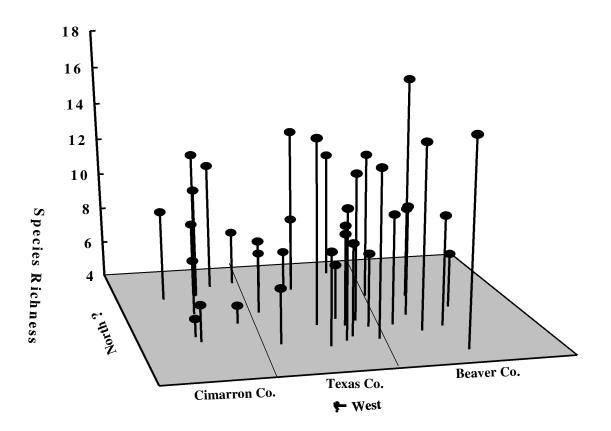
- Figure 8. Species richness of birds during fall surveys at prairie dog towns as a function of cover of pasture grasses within 10 km of the focal town. Richness decreases significantly as the area covered by pasture grasses around prairie dog towns increases ( $R_p$ =-0.473, P=0.046).
- Figure 9. Ordination of local habitat characteristics (red arrows), percent cover by dominant vegetation types within 10 km of a focal prairie dog town (green arrows), and geographic gradients (blue arrows) for summer bird surveys in the Oklahoma Panhandle. See Table 1 for a description of species codes.
- Figure 10. Ordination of local habitat characteristics (red arrows) and percent cover by dominant vegetation types within 10 km of a focal prairie dog town (green arrows), with geographic gradients partialled out, for summer bird surveys in the Oklahoma Panhandle. See Table 1 for a description of species codes.

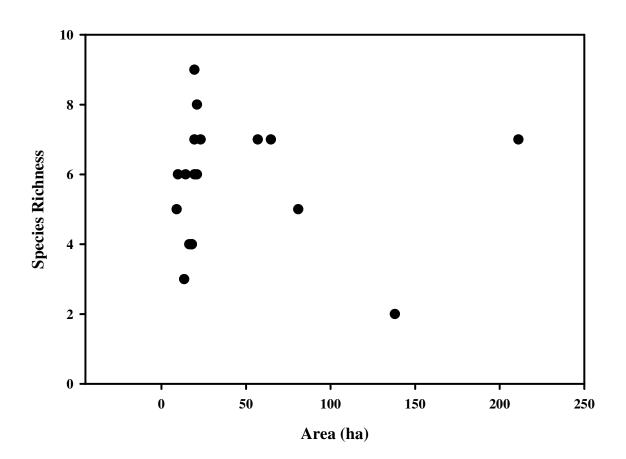


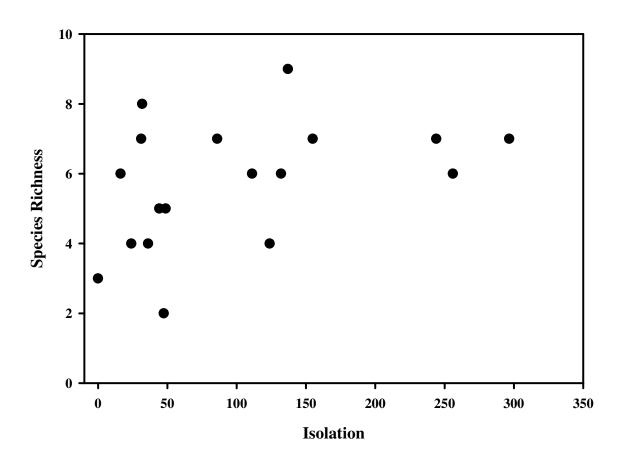




156







18 • • 16 **Species Richness** 14 • • • 12 • 10 8 6 <sup>20</sup> <sup>20</sup> of Forbs <sup>10</sup> <sup>0</sup> Cover of Forbs  $\begin{array}{c} 4 \\ 4 \\ 14000 \\ 12000 \\ 10000 \\ 8000 \\ 4 \\ re_{a} \\ of \\ Scrub \\ (h_{a}) \end{array}$ • 0 0

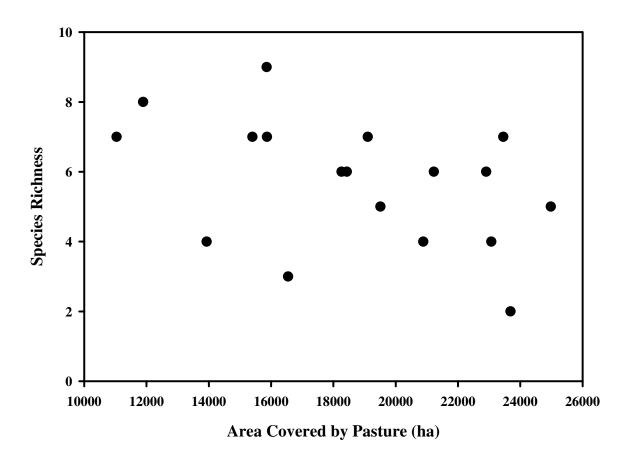


Figure 9

